East Staffordshire Local Plan Planning for Change Strategic Housing Land Availability Assessment (SHLAA) 2013



2013

CONTENTS

1.	What is a Strategic Housing Land Availability Assessment?2
2.	Housing Requirement for East Staffordshire5
3.	SHLAA Progress to date
4.	SHLAA Results9
5.	Principles
6.	2013 Results
7.	Burton upon Trent14
8.	Uttoxeter
9.	Category 1 villages19
10.	Category 2 villages
11.	Category 3 villages
12.	Conclusion
Apper	dix A – SHLAA table
Apper	dix B – Overlapping Sites
Apper	dix C - Excluded Sites42
Apper	idix D – SHLAA Map54
Apper	dix E – SHLAA Trajectory Map55
Apper	dix F – Site Proformas57

1. WHAT IS A STRATEGIC HOUSING LAND AVAILABILITY ASSESSMENT?

- 1.1 A Strategic Housing Land Availability Assessment (SHLAA) is a key element of providing a robust and reliable evidence base for the East Staffordshire LocalPlan. The Government requires every local planning authority to prepare a SHLAA to ensure that sufficient land is made available to deliver housing to meet future needs. The primary role of the SHLAA is to;
 - identify sites with potential for housing;
 - assess their housing potential; and
 - assess when they are likely to be developed
- 1.2 The National Planning Policy Framework, published in March 2012 specifically requires Local Planning Authorities to identify sufficient specific **deliverable** and **developable** sites to deliver housing throughout the Plan period. Footnote 11 and 12 on page 12 of the NPPF set out what are considered to be Deliverable and Developable sites;
 - Footnote 11 To be considered deliverable, sites should be available now, offer a suitable location for development now, and be achievable with a realistic prospect that housing will be delivered on the site within five years and in particular that development of the site is viable. Sites with planning permission should be considered deliverable until permission expires, unless there is clear evidence that schemes will not be implemented within five years, for example they will not be viable, there is no longer a demand for the type of units or sites have long term phasing plans.
 - Footnote 12 To be considered developable, sites should be in a suitable location for housing development and there should be a reasonable prospect that the site is available and could be viably developed at the point envisaged.

2. METHODOLOGY

2.1 The East Staffordshire SHLAA has been prepared in line with the Government's SHLAA Practice Guidance which was published by the Department for Communities and Local Government in 2007¹. This sets out the primary role of the SHLAA, which is to:

¹ Strategic Housing Land Availability Assessments, Practice Guidance, Department for Communities and Local Government, July 2007. This is still valid as it was not revoked following the publication of the NPPF.

- identify specific, deliverable sites for the first five years of a plan that are ready for development, and to keep this topped up over-time in response to market information;
- **identify specific, developable sites for years 6–10**, and ideally years 11– 15, in plans to enable the five year supply to be topped up;
- where it is not possible to identify specific sites for years 11–15 of the plan, indicate
- broad locations for future growth; and
- **not include an allowance for windfalls in the first 10 years of the plan** unless there are justifiable local circumstances that prevent specific sites being identified.
- 2.2 In addition, the Practice Guidance sets out the SHLAA core outputs and a process checklist to be used when undertaking a SHLAA:

CORE OUTPUTS

- **1** A list of sites, cross-referenced to maps showing locations and boundaries of specific sites (and showing broad locations, where necessary)
- **2** Assessment of the deliverability/developability of each identified site (i.e. in terms of its suitability, availability and achievability) to determine when an identified site is realistically expected to be developed
- **3** Potential quantity of housing that could be delivered on each identified site or within each identified broad location (where necessary) or on windfall sites (where justified)
- 4 Constraints on the delivery of identified sites
- **5** Recommendations on how these constraints could be overcome and when

PROCESS CHECKLIST

- 1 The survey and assessment should involve key stakeholders including house builders, social landlords, local property agents and local communities. Other relevant agencies may include the Housing Corporation and English Partnerships (a requirement in areas where they are particularly active)
- 2 The methods, assumptions, judgements and findings should be discussed and agreed upon throughout the process in an open and transparent way, and explained in the Assessment report. The report should include an explanation as to why particular sites or areas have been excluded from the Assessment

- 2.3 Importantly, the SHLAA itself does **not** make policy decisions on future housing allocations, **nor does it allocate** sites to specific land uses. Such policy decisions and allocations of land will be set out in East Staffordshire's emerging Local Plan.
- 2.4 However, the SHLAA does, through a robust assessment process, provide an indication of potential future housing land that could be delivered across the borough, including sites within and outside of existing settlements. The SHLAA will seek to identify as many potential housing sites as possible to ensure a comprehensive assessment process.
- 2.5 The inclusion of a site within the SHLAA should not be taken to imply that they will be allocated for development, or that the Council will consider planning applications favourably.

3. HOUSING REQUIREMENT FOR EAST STAFFORDSHIRE

- 3.1 The Borough Council commissioned Consultants GVA to update their Strategic Housing Market Assessment to identify a locally derived housing target and appropriate plan period. The figure of 8935 dwellings was identified and used as the basis for consultation in the Council's 'Preferred Option' Local Plan in the autumn of 2012. GVA have updated this revised housing figure to take account of 2011 census figures and more recent ONS census releases. This updated SHMA identifies a requirement of 11648 new dwellings. The GVA update is published on the Council's Planning Policy website and supports the publication of the Presubmission Local Plan.
- 3.2 It is clear, given the difficulties associated with delivering brownfield development and the quantum of strategic brownfield sites available, that a proportion of this development will need to occur on greenfield sites.

4. SHLAA PROGRESS TO DATE

PHASE 1

4.1 In January 2007, East Staffordshire Borough Council (ESBC) commissioned consultants White Young Green to undertake a Housing Land Availability Assessment to replace the 2004 Urban Capacity Study. The study (Phase 1) was carried out in conformity with the Draft Practice Guidance "Housing Land Availability Assessments: Identifying Appropriate Land for Housing Development" published by ODPM in December 2005. This study considers the sources of capacity within the existing urban areas of Burton and Uttoxeter. The methodology used reflected the draft guidance that was in place at the time however, the study was limited to sites within the existing urban boundaries of the towns of Burton upon Trent and Uttoxeter and did not include the rural settlements in the Borough. This study identified 44 sites within Burton and Uttoxeter with a total yield of 3,525.

PHASE 2

- 4.2 Further guidance was published by CLG in July 2007 (Strategic Housing Land Availability Assessments, Practice Guidance, Department for Communities and Local Government, July 2007), which extended the scope of housing land availability studies to include consideration of all possible sites within the borough including both urban and rural, greenfield and brownfield, and to identify constraints to their development.
- 4.3 As a result of this, ESBC carried out further work on its SHLAA that included a wider range of sites. This work (Phase 2) followed the standard methodology as set out in the CLG guidance. The Draft SHLAA of the Phase 2 work was then

published for consultation in April 2009. In Phase 2 a total of 104 sites were assessed, with a total site area of 1,460 ha, and yield of some 48,000. From the Phase II study, the total area of land considered developable over the next 15 years amounts to over 1,000 ha, with a potential yield of some **32,000** properties.

ANNUAL REVIEW 2010

- 4.4 Following consultation on the Draft SHLAA, and analysis of the comments received, the Council considered that in order to ensure the document was a robust part of the Councils LDF evidence base, greater involvement of stakeholders was required, and further assessment about the deliverability of sites was also necessary as a result of changes to the economy. Having considered these issues, it was felt further work was necessary in a number of areas, and in line with the CLG guidance it was considered that to look at the SHLAA process from the beginning was the most appropriate way forwards. A SHLAA Panel was set up, and met in September 2009. At this meeting stakeholders were given information about the SHLAA to date, and involvement was sought in decisions relating to various aspects of the SHLAA. A revised SHLAA was published in May 2010, with a full revision of all sites from Phase 1 and 2 and incorporating the comments from the SHLAA panel.
- 4.5 The 2010 SHLAA identified 122 sites within the Borough, with a total yield of **17,449** units.

ANNUAL REVIEW 2011

- 4.6 The Practice Guidance emphasises that the SHLAA is not a one-off study and should be continually updated. ESBC decided to update the SHLAA annually. All sites from the 2010 report were reviewed and any additional sites received by the Council in the period up to December 2010 were assessed and incorporated were necessary.
- 4.7 The 2011 SHLAA identified 133 sites within the Borough with a total yield of **20,876** units.

ANNUAL REVIEW 2012

- 4.8 Following the Strategic Options consultation in August/September 2011, the responses brought a further tranche of sites to be added to the SHLAA through the awareness that a large consultation attracts. These have been added to the existing supply. Sites as late as May 2012 were included in this update. This took the total number of sites up to 144 with a total yield of **22028** units.
- 4.9 It was also felt that it was necessary to reconvene the SHLAA Panel to reassess the principles used to compile the SHLAA. Those that took part in the Panel meetings in 2009/10 were invited back but this was supplemented by representatives from South Derbyshire District Council, a national house builder

and additional agents and consultants to give a wider range of experience. The meeting concentrated on seeking consensus on the principles both for the SHLAA and the criteria to be used to assess sites for the Council's Sustainability Assessment. However, the Panel was keen to discuss and dissect the Council's Five Year supply – which although relevant to the SHLAA, is not entirely based on it and had been updated in March 2012.

4.10 The SHLAA Panel is made up of representatives from a number of local, regional and national organizations representing developers, agents, planning consultants, social housing providers and neighbouring Local authorities. Below is an attendance list of the last meeting in 2012:

Name Paul Burton Phil Randle Philip Hickman Janet Hodson Tom Beavin Guy Longley Mark Sackett Oliver Taylor David Bradshaw Ian Romano Robert Wickham Chris Jones Jonathan Harbottle Ian Willicombe Peter Diffey Neil Arbon Annabel Rooksby	Organization Hallam Land Salloway Rushton Hickman JVH Planning Ltd JVH Planning Pegasus Planning Barton Wilmore Frampton Planning Nurton Developments St Modwen Devts Howard Sharp and Partners Trent and Dove Howard Sharp and Partners DPM (Nurton) P Diffey Associates DPDS Peveril Homes
Annabel Rooksby Russell Crow	South Derbyshire DC

4.11 Discussion at the SHLAA Panel meeting in April 2012 relating to the 'principles' used to identify deliverable and developable sites led to the Council circulating amended 'principles' for comment following the meeting. A single group response was received from the Panel. The comments received were largely based on the way in which the Council identified sites for inclusion in its Five year supply. However, the Panel agreed, following further consultation, that mirroring the footnote in the NPPF on page 12 was acceptable. This approach is not as rigid as the draft principles initially circulated following the meeting which took into account the Panels wish to make planning permission a prerequisite for a site to be included in the first five years.

ANNUAL REVIEW 2013

4.12 Since May 2012 the Council has undertaken further consultation on the Local Plan in the form of the 'East Staffordshire Local Plan - Planning for Change - Preferred Option' document in July 2012. This consultation was focussed on identifying the Council's preferred spatial strategy and locations for new housing and mixed use sites but also setting out a suite of strategic policies.

4.13 Eighteen sites have come forward for inclusion in the SHLAA since last year, primarily as a result of the Preferred Option consultation. These sites have been incorporated into the SHLAA supply where considered acceptable. It was also decided to remove sites included within the SHLAA that have been granted planning permission. It was not felt necessary to recall the SHLAA Panel this year as the principles used to assess sites were agreed with the Panel in 2012 and are considered NPPF compliant. The Council will recall the Panel in the light of new guidance or policy or in response to market signals.

Viability

- 4.14 To supplement the previous year's SHLAA Panel principles the Council considered that it would be useful to undertake plan viability work during the summer of 2013, to support the emerging Local Plan, to seek a view of the viability of SHLAA sites. A discussion with a local Agent, Phil Randle Managing Partner of Salloway, Burton office regarding the viability of sites in general revealed that there was interest in both greenfield and brownfield development sites within and around Burton. His view was that, though all sites will have their own specific issues that may require mitigation measures that could have an impact on the viability of a particular site coming forward, the range of types of sites from 'greenfield rural' to 'brownfield urban' are all potentially viable given a realistic aspiration for development. In terms of mitigation measures, Burton has historically had few issues with heavy contamination which can lead to expensive remediation. Flood risk issues are more prevalent.
- 4.15 Whilst this is anecdotal evidence relating predominantly to Burton, this, along with some of the sites, for instance the former Computer Centre site on Shobnall Road, that have remained vacant for some time, are now beginning to come forward.

5. SHLAA RESULTS

- 5.1 As stated in the Methodology above, the Core Outputs of the SHLAA are to produce the following:
 - A list of sites, cross-referenced to maps showing locations and boundaries of specific sites (and showing broad locations, where necessary)
 - Assessment of the deliverability/developability of each identified site (i.e. in terms of its suitability, availability and achievability) to determine when an identified site is realistically expected to be developed
 - Potential quantity of housing that could be delivered on each identified site or within each identified broad location (where necessary) or on windfall sites (where justified)
 - Constraints on the delivery of identified sites
 - Recommendations on how these constraints could be overcome and when
- 5.2 The results section of this document therefore includes the following in order to meet the above core outputs;
- 5.3 **Appendix A** includes the SHLAA table; this identifies each site included within the SHLAA, and provides the following information;
 - 1. SHLAA reference number and the site address, the reference number corresponds with the SHLAA map included within this document.
 - 2. The size of the site, and its potential yield. (Note this has been adjusted for overlapping sites, and sites which completely overlap with others will have a zero site area/yield)
 - 3. Information about whether a site is regarded as suitable, available and achievable, and whether it is deliverable or developable.
 - 4. A detailed housing trajectory when each site is expected to come forward and what the delivery from a site would be per annum.
- 5.4 **Appendix B** provides a list of those sites that overlap. Where that is the case the yield of the smaller site has been adjusted to take this into account.
- 5.5 **Appendix C** includes a further table of those sites which have been submitted or identified and are no longer included within the SHLAA for various reasons (excluded sites). The background information for each of these sites has been retained, and these sites will be reviewed as the SHLAA is updated.
- 5.6 Appendix D includes the map of all sites (including their reference numbers)
- 5.7 In addition to this map, **Appendix E** includes a map of the housing trajectory and shows each site and when it could be developed based on the information in Appendix A and the trajectory.

5.8 **Appendix F** then includes the proformas of each of the included SHLAA sites, to provide the background information to the table in Appendix A.

6. PRINCIPLES

- 6.1 In arriving at these results, a number of assumptions were used, which had been derived following discussions with the SHLAA panel, these included the following points:
- 6.2 The first issue was that of the current market and that at the present time, brownfield sites were not considered to be viable. This was mentioned primarily in relation to a number of sites within Burton on Trent which currently are occupied by existing uses (mainly employment). As residential land values were felt to be below that of other uses, it would not be realistic in the short term at least to expect businesses to relocate or to sell sites to be used for residential development, as their existing value would be greater. As such in many cases (unless information had been provided to the contrary) a large number of brownfield sites were not able to be included within the first 10 years of the SHLAA housing trajectory, as these sites were not expected to come forward in the short term.

Deliverability and Developability

- 6.3 In terms of assessing deliverability and developability, assumptions were made relating to the timeframe within which a site could be considered available for development. These broadly reflect the footnote on page 12 of the NPPF.
 - Sites were considered to be deliverable, and capable of being included in the first 5 years land supply when demonstrated to be available now, offer a suitable location for development now, and be achievable with a realistic prospect that housing would be delivered on site within five years and, in particular that development on the site is viable.
 - Landowners / agents were contacted in May 2012 to ensure that the SHLAA included the most up to date information available. Sites within the first ten years of the SHLAA were only included when it had been explicitly stated by landowners or agents that this was when they could be developed. However where information had been submitted by landowners, the question was asked if they had taken any steps towards submitting a planning application or contacting an agent/developer, when this was not the case it did not seem realistic to include these sites within the first five years.
 - Also when a site was the subject of a recent planning permission, these sites were also regarded as being capable of being delivered within the first five years
 - Where landowner information was available, but no response was obtained, or when it was not possible to contact the owner/agent, these sites were

automatically placed in the 11-15 years section, as it did not seem robust to include sites when information was out of date.

• If no landowner information had been provided or was not available, these sites were considered not currently developable, and placed in the 16 years and beyond category.

Yield

- 6.4 In relation to yield on site, following discussion with the SHLAA panel in 2012, yield was agreed as being 30dph, again unless information was provided to the contrary, as due to the current market, much higher yields would be unrealistic as these would in many cases necessitate the building of apartments which are considered by the SHLAA Panel at the meeting in 2012 as simply not viable at the present time. As such this standard figure was used for the majority of sites. Indeed, in several cases the overall density is lower than 30 dph, following the removal of a minimum density in national guidance. It was suggested that net developable area could be used, being a more accurate guide, but this also has problems as unless the agent/developer has provided this detail in each case, disagreement could still occur. Given the Panel had formerly agreed 30dph the Council were comfortable continuing with this approach.
- 6.5 In addition to considering reasons for making assessments about each site, it was also important to consider reasons for excluding sites from the SHLAA. The reasons for removing sites were also based on the assumptions agreed with the SHLAA panel at the meetings held in autumn 2009. These were as follows;
 - Yield below threshold It was considered appropriate to restrict SHLAA sites to those sites with a yield of above 10 units of a site area of approx 0.33ha (As this would lead to a yield of 10 at 30dph). This was to ensure the project would be more manageable, having identified approximately 1900 sites prior to using these criteria.
 - Built As the SHLAA has incorporated sites from specific planning applications, and having identified sites from its monitoring data, it was not certain in many cases whether work had started on site or whether sites were complete. Upon visiting sites and based on officer knowledge in many cases sites were found to have been built, and as such excluded. Although the guidance does state that the SHLAA can include sites which are under construction, it was not considered feasible at this stage to include sites once work had been started on them, as records are not always available regarding the number of units completed on a site at any one time.
 - Location unsuitable –These sites have been excluded as they are not located in or adjacent to settlements within the settlement hierarchy, and are in open countryside or a considerable distance from a settlement.
 - Duplicate site A number of sites were identified (mainly through the search of planning applications) or submitted by more than one person that were

duplicates with other sites. Where there is a considerable difference in the size or site boundary, both sites will have been retained (and the yield figures adjusted to take account of this). Although when boundaries were largely the same, one of the sites will have been removed from the SHLAA, with information retained to ensure the most accurate information about delivery could be utilised.

- Site to be retained for employment use An Employment Land Review update, prepared by GVA has been commissioned and will be available on the Councils Planning Policy website. SHLAA sites have been crossreferenced with the list of sites to be retained in this emerging Employment Land Review and as such the Council considers that this document has sufficient weight to enable sites which have been identified for retention as an employment use to be excluded from the SHLAA or where part of a site falls within a site to be retained for employment, it has been recorded as a constraint and the yield adjusted accordingly.
- Site unsuitable physical problems would prevent development These sites were mainly excluded following discussion and agreement with the SHLAA Panel in 2010. A number of sites were discounted for example where topographical constraints, flooding, noise or other environmental conditions would require significant investment to remedy and the site would be unsuitable. Since 2010 sites with significant constraints have been excluded following this approach and no objection was made by the Panel in 2012.
- 6.6 Having determined which sites should be included within the SHLAA, and assessed those within the SHLAA based upon the assumptions listed above, the following results were obtained.

7. 2013 RESULTS

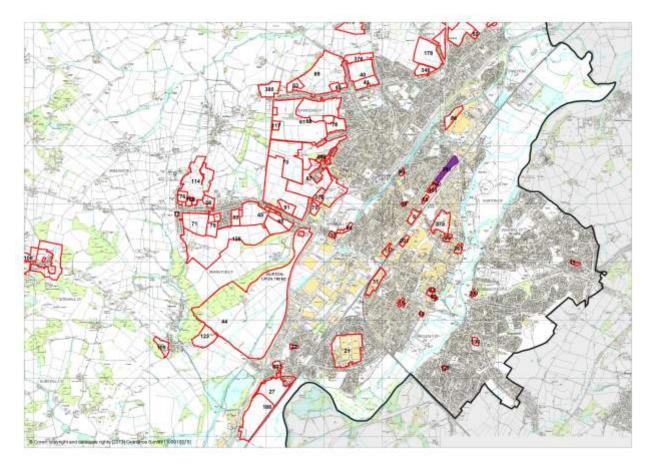
- 7.1 The results following the addition of the sites submitted during 2012/13 are as follows:
- The SHLAA identifies a total of 150 sites following the addition of new sites and the removal of 11 sites that have been removed due to gaining planning permission.
- The total site area included in the SHLAA is 1176ha, providing a total yield of 23385 (taking account of overlapping site areas). However only 17848 are considered developable.
- The SHLAA has identified 62 sites which are considered deliverable within the first 5 years of the plan. These sites have a total yield of 12,104. Although many of the larger sites will be built out over a number of years, and will not be 'complete' within the first five years, and therefore not all of these houses will be delivered within the first five years.
- The total yield expected to be delivered in the first five years is 4003.
- In terms of developable sites between years 6-15, the SHLAA has identified an additional 36 sites.
- The total yield of deliverable and developable sites between years 1-15 is15272.
- An additional yield of 2576has been identified as being delivered after 15 years.
- East Staffordshire's housing requirement, calculated using GVA's SHMA update of 2013, is 11648 covering the plan period from 2012 – 2031. See the Planning Policy pages or the latest position on <u>five year supply</u>.
- The Council has identified the broad location of Derby Road as a potential location for residential development.
- The following table simplifies the results and demonstrates the yield per annum over the SHLAA period.

2013/14	2014/15	2015/16	2016/17	2017/18	2018/19	2019/20	2020/21	2021/22	2022/23	2023/24	2024/25	2025/26	2026/27	2027/28	15 +
0	526	797	1314	1366	1589	1622	1663	1483	1245	1156	930	726	600	255	2576
Cumulative Total	526	1323	2637	4003	5592	7214	8877	10360	11605	12761	13691	14417	15017	15272	17848

7.2 The following section splits the results from each site into the various settlements within East Staffordshire. Namely Burton on Trent and Uttoxeter, followed by the villages within the borough, these will be split into category 1-3 villages as identified within the Settlement Hierarchy.

8. BURTON UPON TRENT

65 sites have been identified in Burton upon Trent; these are shown on the map below.



The following table identifies the sites within Burton

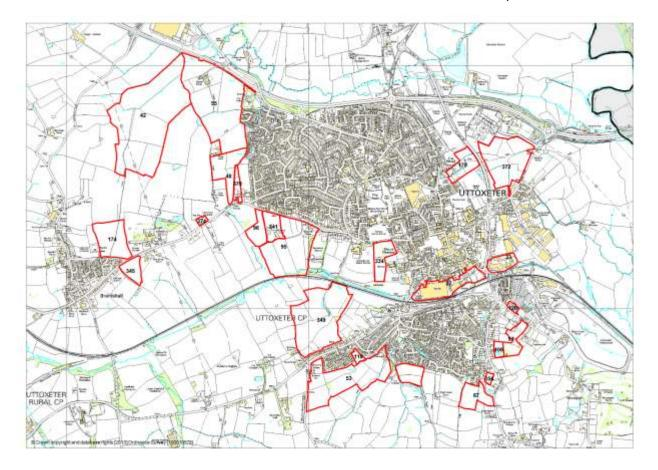
Site Ref	Address	Area	Yield
8	Derby Street	2.86	86
10	Shobnall Rd	1.02	31
13	Curzon Street	1.8	54
15	Vancouver Drive	0.65	20
16	Queen Street	1.2	36
18	Watson Street	0.49	15
21	Branston Depot	25.21	600
22	Lynwood Rd	0.72	22
23	Fleet Street	0.51	15
24	Bond Street	0.73	22
27	Hollyhock Lane	15.54	450
29	Horninglow Street Middle Yard	1.48	44

30	Dallow St/Victoria Rd	0.46	14
31	Crown Industrial Estate	6.32	190
38	Land Rear of the Homestead, Henhurst Hill, Burton upon Trent	3.16	40
40	Land Nth of Harehedge Lane, Burton	19.01	570
41	Land Nth of Harehedge Lane, Burton	6.15	185
44	Land West of the A38 (Lawns Farm)	164.8	2500
45	Land South of Henhurst Hill/Forest Rd	17.19	516
49	Land North of Beamhill Road, Burton	3.03	91
50	Land at St Mary's Lane, Stretton	1.28	38
52	Land at Dovecliffe Rd (26 Dovecliffe Rd) Stretton	2.28	68
61	Upper Outwoods Farm, Beamhill Rd, Anslow	52.06	850
62	Outwoods Hospital Site (Part 2), Burton	1.11	33
63	Land at Bond Street and Green Street, Burton	0.41	12
65	Land Rear of Forest Road (North) Burton	4.75	143
68	Land South of Beamhill Road, Burton	81.07	850
69	Land North of Beamhill Road, West of Tutbury Road, Burton	45.35	680
70	Land South of Field Lane	28	840
71	Land south of Henhurst Hill/Postern Rd	14.25	428
75	Reservoir Road, Burton upon Trent	2.37	71
76	Hopley Road, Burton upon Trent	2.84	85
77	Postern Road, Burton upon Trent	0.36	10
78	Kitling Greaves Lane, Burton upon Trent	8.44	253
79	Henhurst Ridge, Burton upon Trent	5.72	172
80	Aviation Lane, Burton upon Trent	3.94	118
83	Land North of Beamhill Road, East of Longhedge Lane, Burton	3.81	114
86	Beech Lane, Stretton	5.09	300
87	Redhouse Farm, Burton upon Trent	23.3	699
88	Little Burton East, Derby Road, Burton upon Trent	0.89	27
91	Land North of Forest Road, Burton upon Trent	4.11	123
94	Shobnall Sports and Social Club, Burton upon Trent	1.67	50
99	Old Citroen Garage, Horninglow Road, Burton on Trent	0.81	24
103	Five Lands Allotments, Stapenhill	1.24	37
107	Land North of Forest Road, South of Field Land and East of Outwoods Lane	127.5	1912
114	Land east of Hopley Road between Henhurst Hill and Anslow	31	930
117	Land at Outwoods Lane, Burton upon Trent	2.7	81
125	Land at Henhurst Hill, Burton upon Trent	107.6	160
127	Short Street Community Infants School, Stapenhill, Burton upon Trent	0.5	15
150	Leyfields Farm, Henhurst Hill, Burton upon Trent	0.45	14
178	Land North of Stretton, Burton upon Trent	33.53	336
186	Land South of Main Street Branston	43.39	450
	107 Station Street, Burton, DE14 1BX	1.55	74

Strategic Housing Land Availability Assessment | 2013 15

230	Rider House, Stapenhill Road, Burton upon Trent	0.67	67
278	20-24 Dovecliff Road, Stretton	0.39	12
337	Manor Farm, Court Farm Lane / Main Road	1.7	51
343	Land at Derby Road, Graham Fletcher Coaches	0.39	11
346	Land at Bitham Lane, Stretton	4.46	134
359	Land at Derby Road (Tile store, Kwik Fit and adjacent land)	0.97	29
360	Land at Derby Road, Rykneld Metals	0.45	13
361	Former Bargates and Meadowside Centre Car park	2.81	100
368	Land South of Forest Road, Burton	7.51	225
373	Reservoir adjacent to Reservoir Road, Burton	3.66	109
376	Tutbury Road - Extended allocation	5.94	178
378	Coors - Middle Yard, Hawkins Lane	8.5	250
380	Land North of Beamhill Road	7.39	221.7
381	Derby Road, Burton	4.39	131.7

8. UTTOXETER

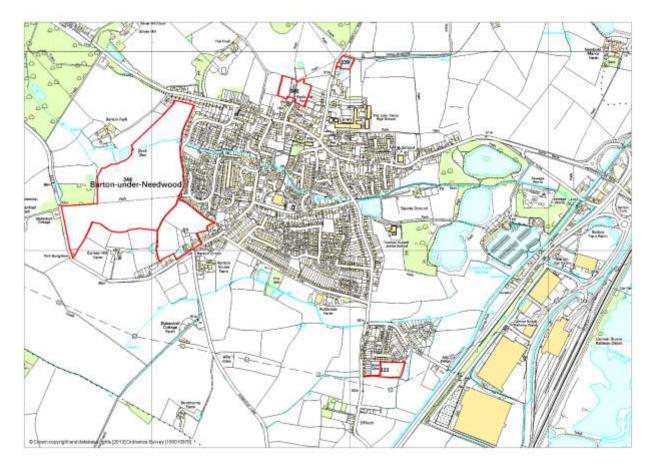


16 sites have been identified in Uttoxeter; these are shown on the map below.

Site Ref	Address	Area	Yield
32	JCB Sites	6.76	257
33	Brookside Rd Uttoxeter	2.8	84
42	Land West of Uttoxeter (Parks Fm)	64.62	410
48	Land off Bramshall Road, Uttoxeter	6.08	182
53	Land at Hazelwalls Farm, (off B5013), Uttoxeter	19.7	591
55	Land West of Uttoxeter (Parks Fm)	27.38	410
67	Land South of Demontfort Way	4.11	123
95	Land South of Bramshall Road, inc Ryecroft Farm, Uttoxeter	15.3	459
96	Land South of Bramshall Road, adj. Ryecroft Lodge, Uttoxeter	3	90
97	Land south of Wood Lane, Uttoxeter	4	120
100	Land East of Highwood Road, Uttoxeter	0.96	29
118	Land at the rear of 61 Stafford Road, Uttoxeter	0.71	21
120	Land off Wood Lane, Uttoxeter Racecourse	0.52	16
179	Land West of Dove Way, Uttoxeter	4.04	121

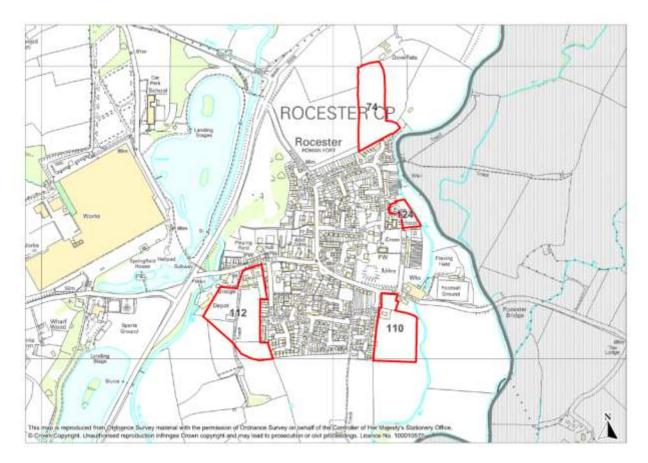
334	Land at Stone Road, Uttoxeter	3.96	119
341	Roycroft Lodge, Uttoxeter	3.1	93
349	Blounts Green Farm, Stafford Road, Uttoxeter	19.38	435
356	Land North of DeMontfort Way, Uttoxeter	0.5	15
372	Derby Road, Uttoxeter	12.79	150
379	Land to the West of Uttoxeter	1.35	40.5

BARTON UNDER NEEDWOOD



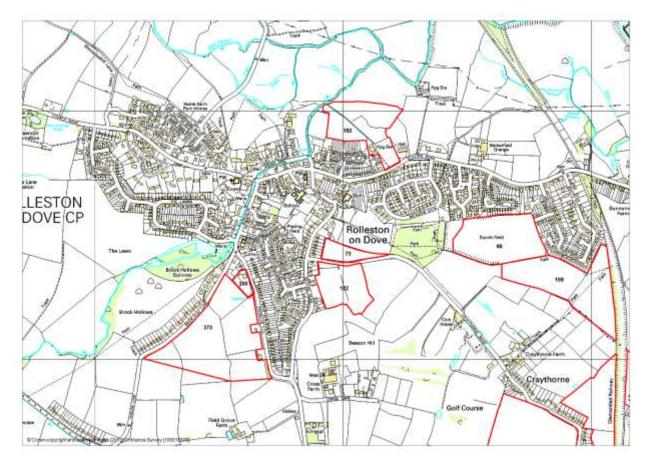
Site Ref	Address	Area	Yield
51	Land to the North West of Barton under Needwood	5.1	153
333	Land at Hardy Close, Barton under Needwood	0.89	22
339	Land at Dunstall Road, Barton under Needwood	0.41	12
340	Land at Radhurst, Barton under Needwood	1.5	25
344	Barton Park Farm, Barton under Needwood	21.7	250

ROCESTER



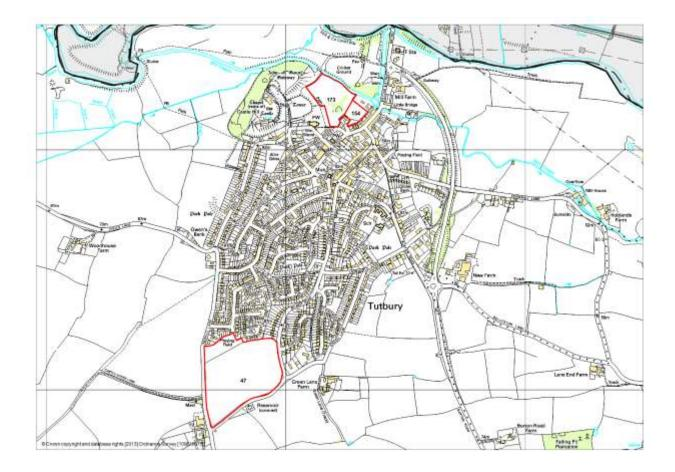
Site Ref	Address	Area	Yield
74	Land off Northfield Avenue, Rocester	2.26	68
110	The Beeches and Land Adjacent Mill Street, Rocester	2.6	78
112	Land at Main Street, Rocester	4.1	123
124	Land at Eyes Farm, Rocester	0.53	16

ROLLESTON ON DOVE



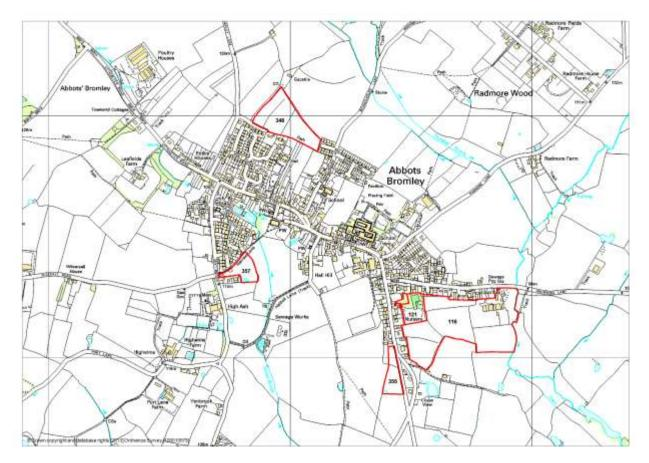
Site Ref	Address	Area	Yield
66	Land at Rolleston on Dove	6.02	120
73	Land at Craythorne Road, Rolleston on Dove	1.23	37
98	Land off Meadow View, Rolleston on Dove	1.21	36
122	Land at Craythorne Road/ Beacon Road, Rolleston on Dove	3.4	102
159	Land South of Walford Road, Rolleston on Dove	7.53	226
182	Land North of Station Road, Rolleston on Dove	2.03	61
338	Land at Knowles Hill, Rolleston on Dove	0.51	15
375	Knowles Hill, Rolleston	10.85	325

TUTBURY



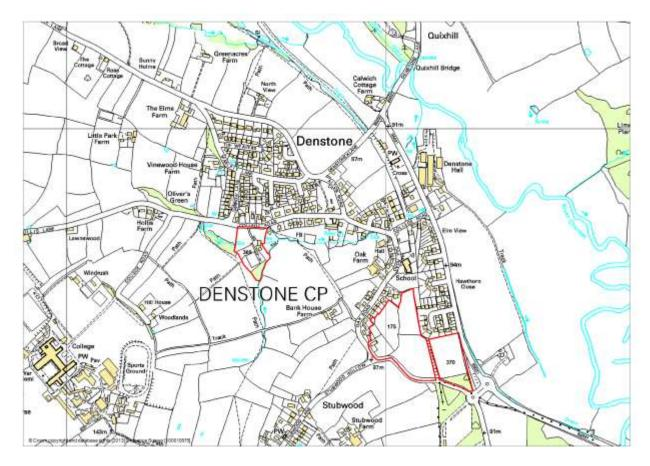
Site Ref	Address	Area	Yield
47	Land at Belmot Road, Tutbury	8.5	255
154	Land at Manor Farm, Tutbury	0.56	17
173	Land adjacent to Manor Farm Tutbury	2.3	69

ABBOTS BROMLEY



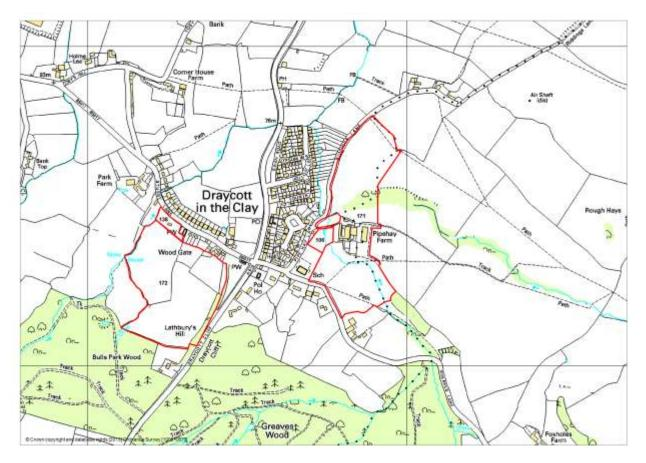
Site Ref	Address	Area	Yield
116	Land at Ashbrook Lane, Abbots Bromley	10.6	318
121	Land at Woodland Barn Nurseries, Abbots Bromley	1.01	30
348	Land at Bagots View, Abbots Bromley	3.15	95
355	Land south of Thyme House, Lichfield Road, Abbotts Bromley	1.05	31.5
357	Land off Goose Lane, Abbots Bromley	1.01	20

DENSTONE



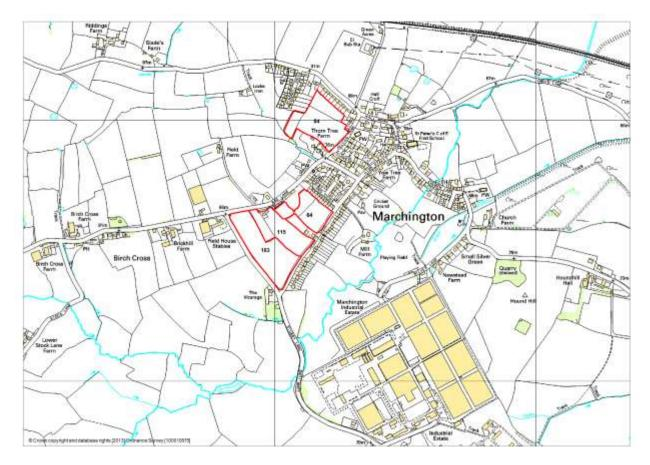
Site Ref	Address	Area	Yield
175	Land at Oak Road, Denstone	3.47	52
369	Land at The Croft, College Road, Denstone	1.24	37
370	Land to the South of Denstone	1.5	45

DRAYCOTT IN THE CLAY



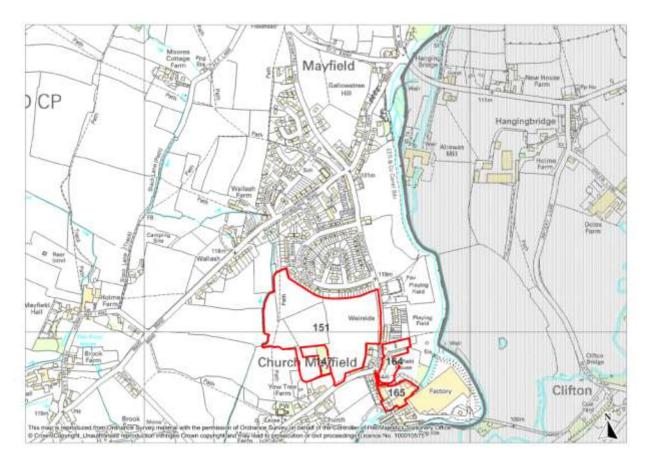
Site Ref	Address	Area	Yield
106	Land at Pipehays Lane, Draycott in the Clay	0.59	18
138	Land at Stubby Lane, Draycott in the Clay	0.36	11
171	Land East of Draycott-in-the-Clay	9.98	299
172	Land West of Draycott-in-the-Clay	8.49	255

MARCHINGTON



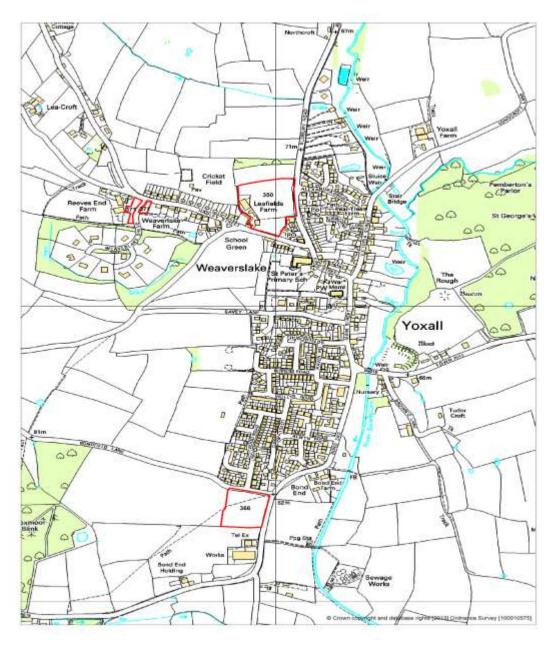
Site Ref	Address	Area	Yield
64	Jacks Lane, Marchington	1.61	48
84	Land at Allens Lane, Marchington	2.8	84
115	Land between Bag Lane and Jacks Lane, Marchington	2.05	62
183	Land along the B5017, Marchington	3.13	94

MAYFIELD



Site Ref	Address	Area	Yield
147	Land adjoining the Vicarage, Mayfield, Staffordshire	0.34	10
151	Land off Coneygree Lane, Church Mayfield, Staffordshire	7.54	226
164	Mayfield House, Mayfield, Ashbourne	0.71	21
165	Mayfield Yarns Yard, Mayfield, Ashbourne	0.76	23

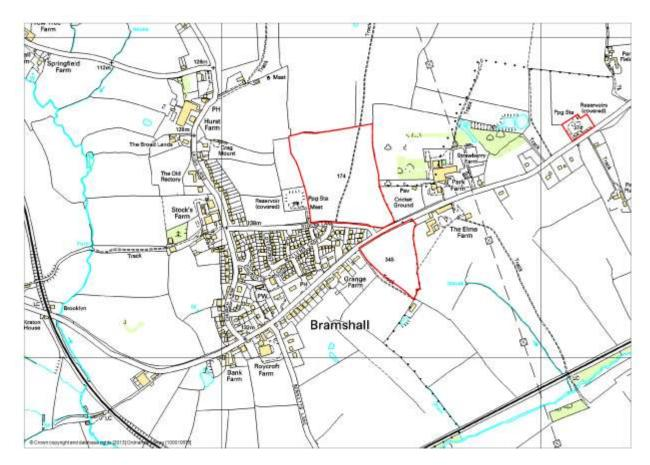
YOXALL



Site Ref	Address	Area	Yield
350	Site West of Sudbury Road, Yoxall	4.36	131
366	Land off Bondfield Lane, Yoxall	1.41	42
371	Land adjacent to Weaverlake Drive, Yoxall	0.3	9

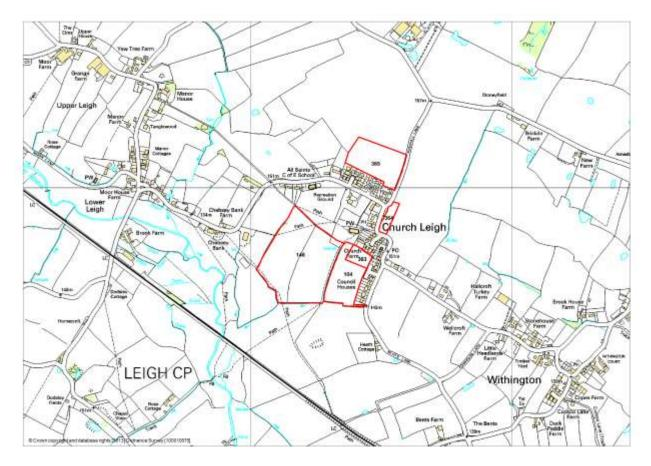
11. CATEGORY 3 VILLAGES

BRAMSHALL



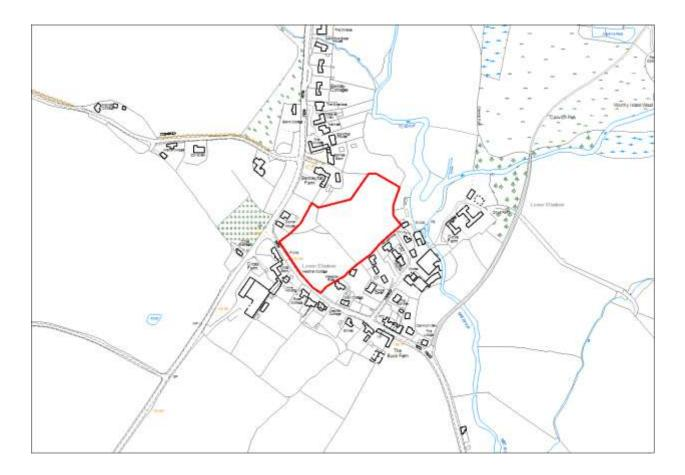
Site Ref	Address	Area	Yield
174	Land at Bramshall, Uttoxeter	7.31	219
345	Land along Bramshall Road, Bramshall	2.56	76.8
374	Covered (Redundant) Reservoir, Bramshall Road	0.48	14

CHURCH LEIGH



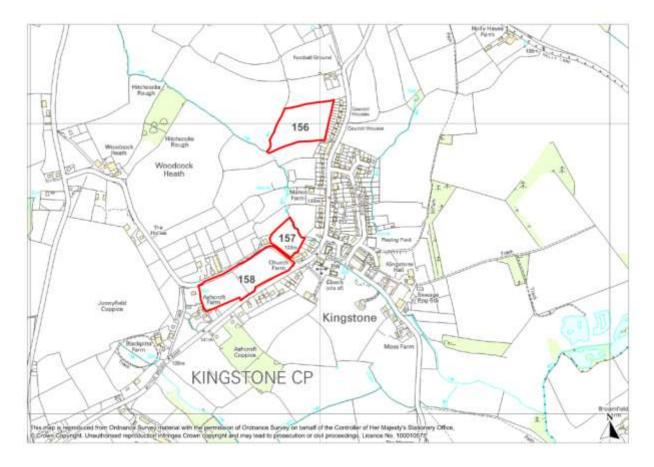
Site Ref	Address	Area	Yield
104	Land South East of Church Leigh	2.73	82
146	Land adjacent to All Saints Church, Leigh, Staffordshire	7.52	226
363	Land to the South East of Church Leigh	0.51	10
364	Land off Park Hall Road, Church Leigh	0.41	10
365	Land to the North of Church Leigh	2.63	40

ELLASTONE



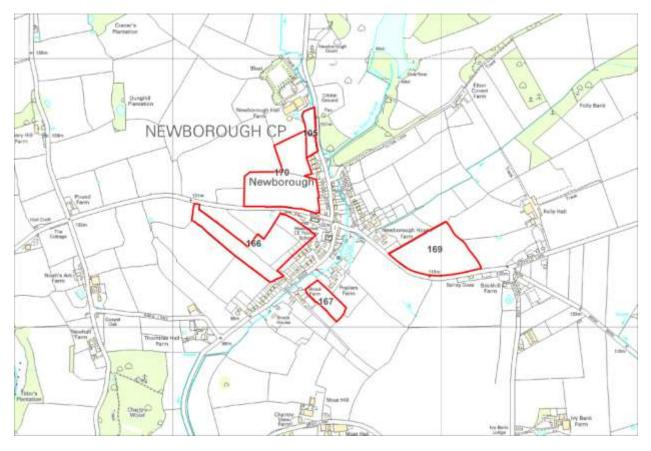
Site Ref	Address	Area	Yield
367	Land off Dove Street, Ellastone	1.67 ha	50

KINGSTONE



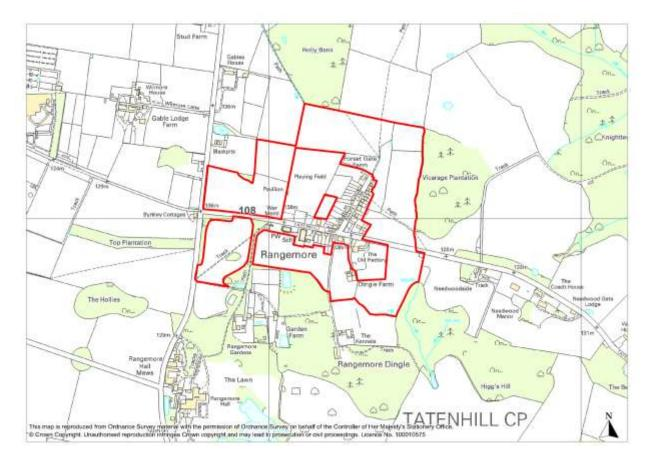
Site Ref	Address	Area	Yield
156	Land adjacent to Council Houses, Kingstone, Uttoxeter	2.4	72
157	Land adjacent to Cherry Trees, Kingstone, Uttoxeter	0.89	27
158	Land along Potts Lane, Kingstone, Uttoxeter	3.22	97

NEWBOROUGH



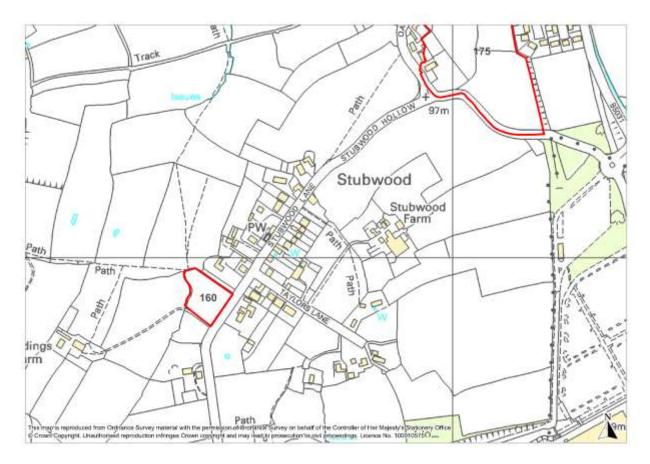
Site Ref	Address	Area	Yield
105	Land at Hollybush Road, Newborough	0.68	20
166	Land between Church Lane and Yoxall Road, Newborough	4.69	141
167	Land at Yoxall Road, Newborough	0.98	29
169	Land East of Newborough	3.96	119
170	Land West of Newborough	5.27	158

RANGEMORE



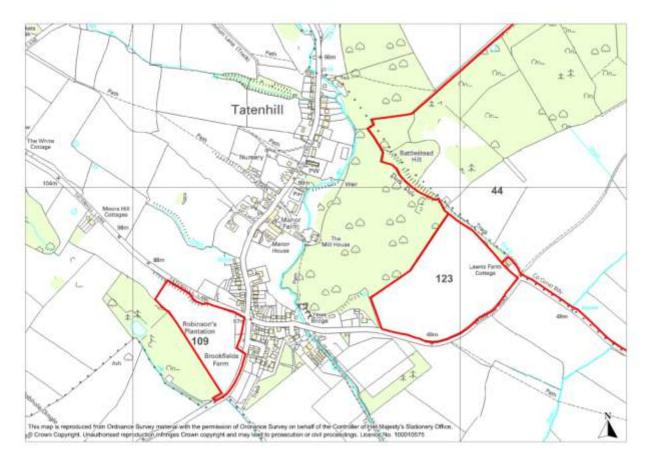
Site Ref	Address	Area	Yield
108	Land at Rangemore	23.92	718

STUBWOOD



Site Ref	Address	Area	Yield
160	Land at Stubwood, Uttoxeter	0.46	14

TATENHILL



Site Ref	Address	Area	Yield
109	Land at Tatenhill	4.36	131
123	Land fronting Branston Road, Tatenhill	9.6	288

12. CONCLUSION

12.1 The Council's SHLAA has identified a total of 150 sites within the Borough. All of these sites have a potential yield of over ten units. Whilst this document makes judgements about the suitability of sites, and their deliverability, these judgements in no way indicate that a site will actually come forward for housing development, nor that it would receive planning permission should it be applied for. As such, within the proformas in Appendix E the Council has included information about existing local plan policy. This however is additional information, and has not been used to assess whether or not a site is suitable.

Total number of dwellings in SHLAA	23385 (of which 17,848 are deliverable of developable)
0 – 5 years	4,003
6 – 10 years	7,602
11 – 15 years	3,667
15+	2,576
Number of sites added this year	18
Potential yield (of this year's sites)	1,955
Number of sites removed (received	11(one site granted consent for educational use)
Planning Permission/deleted	
Yield	708

SHLAA Stats:

- 12.2 Of the sites identified, the Council has identified 62 deliverable sites, that is, sites which could (if planning permission were granted) come forwards for housing development and be delivered within the first five years (2013-2018). On some of the larger sites however, delivery would take place over more than five years, these first five years of deliverable sites includes sites where there would be some units delivered within this period.
- 12.3 In addition, there are 36 developable sites, which are in a suitable location for development, there is a reasonable prospect that it will be available and it could be developed at a point in time. The sites included within this period are sites where there are less definite plans for delivery on a site, or where ownership issues or other factors will prevent sites being delivered earlier.
- 12.4 This year the Council transferred sites that have received planning permission from the SHLAA to its list of commitments. This included 10 sites with a total yield of 708 dwellings. The Council's list of commitments makes up part of its five year land supply. A further 1025 dwellings are identified from pipeline sites that are identified in the SHLAA and expected to gain consent in time to deliver completions within five years.

- 12.5 Of the sites within the SHLAA, 75% of them are on Greenfield land, and 25% are Brownfield sites.
- 12.5 The location of these sites can be seen on the map in Appendix D, which shows sites in relation to where they fall within the housing trajectory.

See separate file

APPENDIX B – OVERLAPPING SITES

SHLAA	Site Address	Overlap?
Reference		
186	Land South of Main Street Branston	Yes - site completely includes number 27
27	Hollyhock Lane	Yes - site completely included in site 186
40	Land Nth of Harehedge Lane, Burton	Yes - includes all of site number 41
41	Land Nth of Harehedge Lane, Burton	Yes - site completely included in site number 40
42	Land West of Uttoxeter (Parks Fm)	Yes - site includes all of site number 55
55	Land West of Uttoxeter (Parks Fm)	Yes - site completely included in 42
125	Land at Henhurst Hill, Burton upon Trent	Yes - site includes all of site 71, 80, and 65, and part of 79, and majority of site 45
45	Land South of Henhurst Hill/Forest Rd	Yes - majority of site is included within site 125
65	Land Rear of Forest Road (North) Burton	Yes - site is completely included within site 125
71	Land south of Henhurst Hill/Postern Rd	Yes - site is completely included in site 125
79	Henhurst Ridge, Burton upon Trent	Yes - part of site is included within site 125
80	Aviation Lane, Burton upon Trent	Yes - site is completely included in site 125
69	Land North of Beamhill Road, West of Tutbury Road, Burton	Yes - site includes all of site number 49 and 83
49	Land North of Beamhill Road, Burton	Yes - site completely included in 69
83	Land North of Beamhill Road, East of Longhedge Lane, Burton	Yes - site completely included in 69
<u> </u>	Land South of Roomhill Dood Durton	Voc. cito includos ell of sito number
68	Land South of Beamhill Road, Burton	Yes - site includes all of site number 61 and 117 and 78
61	Upper Outwoods Farm, Beamhill Rd, Anslow	Yes - Site is completely included in site 68. Site overlaps with number

78 78 Kitling Greaves Lane, Burton upon Trent Yes - site is included in site number 68. Site overlaps with 61. 117 Land at Outwoods Lane, Burton upon Trent Yes - Site is completely included in site 68 107 Land North of Forest Road, South of Field Land Yes - site includes all of sites 70, 87, and 91 70 Land South of Field Lane Yes - site is completely included in 107 87 Redhouse Farm, Burton upon Trent Yes - site is completely included in 107 91 Land North of Forest Road, Burton upon Trent Yes - site is completely included in 107 91 Land North of Forest Road, Burton upon Trent Yes - site is completely included in 107 91 Land North of Forest Road, Burton upon Trent Yes - site is completely included in 107 91 Land North of Forest Road, Burton upon Trent Yes - site includes all of site 76 and Anslow 76 Hopley Road, Burton upon Trent Yes - site includes all of site 76 within site 114 94 Shobnall Sports and Social Club, Burton Yes - site overlaps with site 298 298 Land off Shobnall Road, Burton Yes - site completely included within number 100 100 Land East of Highwood Road, Uttoxeter Yes - some overlap with site 94 97 Land st Hollybush R	SHLAA Reference	Site Address	Overlap?
68. Site overlaps with 61. 117 Land at Outwoods Lane, Burton upon Trent Yes - Site is completely included in site 68 107 Land North of Forest Road, South of Field Land and East of Outwoods Lane Yes - site includes all of sites 70, 87, and 91 70 Land South of Field Lane Yes - site is completely included in 107 87 Redhouse Farm, Burton upon Trent Yes - site is completely included in 107 91 Land North of Forest Road, Burton upon Trent Yes - site is completely included in 107 91 Land North of Forest Road, Burton upon Trent Yes - site is completely included in 107 91 Land North of Forest Road, Burton upon Trent Yes - site is completely included in 107 91 Land Anslow Yes - site is completely included in 107 114 Land east of Hopley Road between Henhurst Hill Yes - site is completely included within site 114 94 Shobnall Sports and Social Club, Burton Yes - site overlaps with site 298 298 Land off Shobnall Road, Burton Yes - site overlaps with site 94 97 Land south of Wood Lane, Uttoxeter Yes - site completely included within number 100 100 Land East of Highwood Road, Uttoxeter Yes - some overlap with site number 105 105 Land			78
site 68 107 Land North of Forest Road, South of Field Land and East of Outwoods Lane 107 Land South of Field Lane 107 87 Redhouse Farm, Burton upon Trent Yes - site is completely included in 107 91 Land North of Forest Road, Burton upon Trent Yes - site is completely included in 107 114 Land east of Hopley Road between Henhurst Hill Yes - site is completely included within site 114 94 Shobnall Sports and Social Club, Burton Yes - site overlaps with site 298 298 Land off Shobnall Road, Burton Yes - site completely included 97 Land south of Wood Lane, Uttoxeter Yes - site completely included within number 105 105 Land at Hollybush Road, Newborough Yes - some overlap with site 107 114 Land East of Draycott-in-the-Clay Yes - site completely included within number 170 115 Land at Pipehays Lane, Draycott in the Clay Yes - site completely included within number 171 116 Land at Ashbrook Lane, Abbots Bromley Yes - site includes all of site 121 Yes - site includes all of site 121 Yes - site includes all of site 121 Yes - site completely included Within number 171	78	Kitling Greaves Lane, Burton upon Trent	
and East of Outwoods Lane and 91 70 Land South of Field Lane Yes - site is completely included in 107 87 Redhouse Farm, Burton upon Trent Yes - site is completely included in 107 91 Land North of Forest Road, Burton upon Trent Yes - site is completely included in 107 91 Land North of Forest Road, Burton upon Trent Yes - site is completely included in 107 114 Land east of Hopley Road between Henhurst Hill Yes - site includes all of site 76 and Anslow 76 Hopley Road, Burton upon Trent Yes - site is completely included within site 114 94 Shobnall Sports and Social Club, Burton Yes - site overlaps with site 298 298 Land off Shobnall Road, Burton Yes - site completely included within number 100 100 Land East of Highwood Road, Uttoxeter Yes - site completely included within number 97 170 Land West of Newborough Yes - some overlap with site number 105 105 Land at Hollybush Road, Newborough Yes - some overlap with site number 170 171 Land East of Draycott-in-the-Clay Yes - site completely included within number 171 116 Land at Ashbrook Lane, Abbots Bromley Yes - site completely included in 116 Land at Woodland	117	Land at Outwoods Lane, Burton upon Trent	
and East of Outwoods Lane and 91 70 Land South of Field Lane Yes - site is completely included in 107 87 Redhouse Farm, Burton upon Trent Yes - site is completely included in 107 91 Land North of Forest Road, Burton upon Trent Yes - site is completely included in 107 91 Land North of Forest Road, Burton upon Trent Yes - site is completely included in 107 114 Land east of Hopley Road between Henhurst Hill Yes - site includes all of site 76 and Anslow 76 Hopley Road, Burton upon Trent Yes - site is completely included within site 114 94 Shobnall Sports and Social Club, Burton Yes - site overlaps with site 298 298 Land off Shobnall Road, Burton Yes - site completely included within number 100 100 Land East of Highwood Road, Uttoxeter Yes - site completely included within number 97 170 Land West of Newborough Yes - some overlap with site number 105 105 Land at Hollybush Road, Newborough Yes - some overlap with site number 170 171 Land East of Draycott-in-the-Clay Yes - site completely included within number 171 116 Land at Ashbrook Lane, Abbots Bromley Yes - site completely included in 116 Land at Woodland			
10787Redhouse Farm, Burton upon TrentYes - site is completely included in 10791Land North of Forest Road, Burton upon TrentYes - site is completely included in 10791Land east of Hopley Road between Henhurst Hill and AnslowYes - site includes all of site 76 	107	-	
107 91 Land North of Forest Road, Burton upon Trent Yes - site is completely included in 107 114 Land east of Hopley Road between Henhurst Hill and Anslow Yes - site includes all of site 76 76 Hopley Road, Burton upon Trent Yes - site is completely included within site 114 94 Shobnall Sports and Social Club, Burton Yes - site overlaps with site 298 298 Land off Shobnall Road, Burton Yes - site overlaps with site 94 97 Land south of Wood Lane, Uttoxeter Yes - site completely included within number 100 100 Land East of Highwood Road, Uttoxeter Yes - site completely included within number 97 170 Land West of Newborough Yes - some overlap with site number 105 105 Land at Hollybush Road, Newborough Yes - some overlap with site number 170 171 Land East of Draycott-in-the-Clay Yes - some overlap with site number 170 106 Land at Pipehays Lane, Draycott in the Clay Yes - site completely included within number 171 116 Land at Ashbrook Lane, Abbots Bromley Yes - site includes all of site 121 121 Land at Woodland Barn Nurseries, Abbots Yes - site completely included in	70	Land South of Field Lane	
107 114 Land east of Hopley Road between Henhurst Hill Yes - site includes all of site 76 76 Hopley Road, Burton upon Trent Yes - site is completely included within site 114 94 Shobnall Sports and Social Club, Burton Yes - site overlaps with site 298 298 Land off Shobnall Road, Burton Yes - site overlaps with site 94 97 Land south of Wood Lane, Uttoxeter Yes - site completely included within number 100 100 Land East of Highwood Road, Uttoxeter Yes - site completely included within number 97 170 Land West of Newborough Yes - some overlap with site number 105 105 Land at Hollybush Road, Newborough Yes - some overlap with site number 106 106 Land at Pipehays Lane, Draycott in the Clay Yes - site completely included within number 171 116 Land at Ashbrook Lane, Abbots Bromley Yes - site includes all of site 121 121 Land at Woodland Barn Nurseries, Abbots Yes - site completely included in	87	Redhouse Farm, Burton upon Trent	
and Anslow 76 Hopley Road, Burton upon Trent Yes - site is completely included within site 114 94 Shobnall Sports and Social Club, Burton Yes - site overlaps with site 298 298 Land off Shobnall Road, Burton Yes - site overlaps with site 94 97 Land south of Wood Lane, Uttoxeter Yes - includes all of site number 100 100 Land East of Highwood Road, Uttoxeter Yes - site completely included within number 97 170 Land West of Newborough Yes - some overlap with site number 105 105 Land at Hollybush Road, Newborough Yes - some overlap with site number 170 171 Land East of Draycott-in-the-Clay Yes - site completely included within number 170 171 Land at Pipehays Lane, Draycott in the Clay Yes - site completely included within number 171 116 Land at Ashbrook Lane, Abbots Bromley Yes - site includes all of site 121 121 Land at Woodland Barn Nurseries, Abbots Yes - site completely included in	91	Land North of Forest Road, Burton upon Trent	
and Anslow 76 Hopley Road, Burton upon Trent Yes - site is completely included within site 114 94 Shobnall Sports and Social Club, Burton Yes - site overlaps with site 298 298 Land off Shobnall Road, Burton Yes - site overlaps with site 94 97 Land south of Wood Lane, Uttoxeter Yes - includes all of site number 100 100 Land East of Highwood Road, Uttoxeter Yes - site completely included within number 97 170 Land West of Newborough Yes - some overlap with site number 105 105 Land at Hollybush Road, Newborough Yes - some overlap with site number 170 171 Land East of Draycott-in-the-Clay Yes - site completely included within number 170 171 Land at Pipehays Lane, Draycott in the Clay Yes - site completely included within number 171 116 Land at Ashbrook Lane, Abbots Bromley Yes - site includes all of site 121 121 Land at Woodland Barn Nurseries, Abbots Yes - site completely included in			
within site 114 94 Shobnall Sports and Social Club, Burton Yes - site overlaps with site 298 298 Land off Shobnall Road, Burton Yes - site overlaps with site 94 97 Land south of Wood Lane, Uttoxeter Yes - includes all of site number 100 100 Land East of Highwood Road, Uttoxeter Yes - site completely included within number 97 100 Land West of Newborough Yes - some overlap with site number 105 105 Land at Hollybush Road, Newborough Yes - some overlap with site number 170 171 Land East of Draycott-in-the-Clay Yes - includes all of site number 106 106 Land at Pipehays Lane, Draycott in the Clay Yes - site completely included within number 171 116 Land at Ashbrook Lane, Abbots Bromley Yes - site includes all of site 121 121 Land at Woodland Barn Nurseries, Abbots Yes - site completely included in	114		Yes - site includes all of site 76
298 Land off Shobnall Road, Burton Yes - site overlaps with site 94 97 Land south of Wood Lane, Uttoxeter Yes - includes all of site number 100 100 Land East of Highwood Road, Uttoxeter Yes - site completely included within number 97 170 Land West of Newborough Yes - some overlap with site number 105 105 Land at Hollybush Road, Newborough Yes - some overlap with site number 170 171 Land East of Draycott-in-the-Clay Yes - includes all of site number 106 106 Land at Pipehays Lane, Draycott in the Clay Yes - site completely included within number 171 116 Land at Ashbrook Lane, Abbots Bromley Yes - site includes all of site 121 121 Land at Woodland Barn Nurseries, Abbots Yes - site completely included in	76	Hopley Road, Burton upon Trent	
298 Land off Shobnall Road, Burton Yes - site overlaps with site 94 97 Land south of Wood Lane, Uttoxeter Yes - includes all of site number 100 100 Land East of Highwood Road, Uttoxeter Yes - site completely included within number 97 170 Land West of Newborough Yes - some overlap with site number 105 105 Land at Hollybush Road, Newborough Yes - some overlap with site number 170 171 Land East of Draycott-in-the-Clay Yes - includes all of site number 106 106 Land at Pipehays Lane, Draycott in the Clay Yes - site completely included within number 171 116 Land at Ashbrook Lane, Abbots Bromley Yes - site includes all of site 121 121 Land at Woodland Barn Nurseries, Abbots Yes - site completely included in			
97 Land south of Wood Lane, Uttoxeter Yes - includes all of site number 100 100 Land East of Highwood Road, Uttoxeter Yes - site completely included within number 97 170 Land West of Newborough Yes - some overlap with site number 105 105 Land at Hollybush Road, Newborough Yes - some overlap with site number 170 171 Land East of Draycott-in-the-Clay Yes - includes all of site number 106 106 Land at Pipehays Lane, Draycott in the Clay Yes - site completely included within number 171 116 Land at Ashbrook Lane, Abbots Bromley Yes - site includes all of site 121 121 Land at Woodland Barn Nurseries, Abbots Yes - site completely included in	94	•	Yes - site overlaps with site 298
100 Land East of Highwood Road, Uttoxeter Yes - site completely included within number 97 170 Land West of Newborough Yes - some overlap with site number 105 105 Land at Hollybush Road, Newborough Yes - some overlap with site number 105 105 Land East of Draycott-in-the-Clay Yes - some overlap with site number 170 171 Land East of Draycott-in-the-Clay Yes - includes all of site number 106 106 Land at Pipehays Lane, Draycott in the Clay Yes - site completely included within number 171 116 Land at Ashbrook Lane, Abbots Bromley Yes - site includes all of site 121 121 Land at Woodland Barn Nurseries, Abbots Yes - site completely included in	298	Land off Shobnall Road, Burton	Yes - site overlaps with site 94
100 Land East of Highwood Road, Uttoxeter Yes - site completely included within number 97 170 Land West of Newborough Yes - some overlap with site number 105 105 Land at Hollybush Road, Newborough Yes - some overlap with site number 105 105 Land East of Draycott-in-the-Clay Yes - some overlap with site number 170 171 Land East of Draycott-in-the-Clay Yes - includes all of site number 106 106 Land at Pipehays Lane, Draycott in the Clay Yes - site completely included within number 171 116 Land at Ashbrook Lane, Abbots Bromley Yes - site includes all of site 121 121 Land at Woodland Barn Nurseries, Abbots Yes - site completely included in	97	Land south of Wood Lang Littoyatar	Ves - includes all of site number 100
within number 97 170 Land West of Newborough Yes - some overlap with site number 105 105 Land at Hollybush Road, Newborough Yes - some overlap with site number 170 171 Land East of Draycott-in-the-Clay Yes - includes all of site number 106 106 Land at Pipehays Lane, Draycott in the Clay Yes - site completely included within number 171 116 Land at Ashbrook Lane, Abbots Bromley Yes - site includes all of site 121 121 Land at Woodland Barn Nurseries, Abbots			
number 105105Land at Hollybush Road, NewboroughYes - some overlap with site number 170171Land East of Draycott-in-the-ClayYes - includes all of site number 106106Land at Pipehays Lane, Draycott in the ClayYes - site completely included within number 171116Land at Ashbrook Lane, Abbots BromleyYes - site includes all of site 121121Land at Woodland Barn Nurseries, AbbotsYes - site completely included in	100		
number 105105Land at Hollybush Road, NewboroughYes - some overlap with site number 170171Land East of Draycott-in-the-ClayYes - includes all of site number 106106Land at Pipehays Lane, Draycott in the ClayYes - site completely included within number 171116Land at Ashbrook Lane, Abbots BromleyYes - site includes all of site 121121Land at Woodland Barn Nurseries, AbbotsYes - site completely included in			
number 170 171 Land East of Draycott-in-the-Clay Yes - includes all of site number 106 106 Land at Pipehays Lane, Draycott in the Clay Yes - site completely included within number 171 116 Land at Ashbrook Lane, Abbots Bromley Yes - site includes all of site 121 121 Land at Woodland Barn Nurseries, Abbots Yes - site completely included in	170	Land West of Newborough	-
106Land at Pipehays Lane, Draycott in the ClayYes - site completely included within number 171116Land at Ashbrook Lane, Abbots BromleyYes - site includes all of site 121121Land at Woodland Barn Nurseries, AbbotsYes - site completely included in	105	Land at Hollybush Road, Newborough	•
106Land at Pipehays Lane, Draycott in the ClayYes - site completely included within number 171116Land at Ashbrook Lane, Abbots BromleyYes - site includes all of site 121121Land at Woodland Barn Nurseries, AbbotsYes - site completely included in			
within number 171 116 Land at Ashbrook Lane, Abbots Bromley Yes - site includes all of site 121 121 Land at Woodland Barn Nurseries, Abbots Yes - site completely included in		· · ·	
121 Land at Woodland Barn Nurseries, Abbots Yes - site completely included in	106	Land at Pipehays Lane, Draycott in the Clay	• •
121 Land at Woodland Barn Nurseries, Abbots Yes - site completely included in			
		· · · · · ·	
	121	-	

APPENDIX C - EXCLUDED SITES

SHLAA Ref	Previo Referei		Address	Reason for Exclusion
2	Phase I	6	Rolleston Road	Yield below threshold
3	Phase I	9	Wetmore	Site to be retained for employment use
4	Phase I	10	Wetmore Rd	Site to be retained for employment use
6	Phase I	14	Arthur Street	Site to be retained for employment use
7	Phase I	15	Victoria Crescent	Site to be retained for employment use
9	Phase I	20	Station Street	Duplicate Site
11	Phase I	21	Shobnall Rd	Duplicate Site
12	Phase I	23	Shobnall Rd (Waste Site)	Site to be retained for employment use
14	Phase I	28	Scalpcliffe Close	Site unsuitable - physical problems would prevent development
17	Phase I	33	Broadway Street	Yield below threshold
19	Phase I	35	Blackpool Street	Yield below threshold
25	Phase I	41	Manor Farm	Duplicate Site
28	Phase I	44	Lichfield Road	Location unsuitable
34	Phase I	101	Eastfields Rd Uttoxeter	Site unsuitable - physical problems would prevent development
35	Phase I	53	All Saints Road	Yield below threshold
36	Phase I	54	Bond Street / Green Street	Yield below threshold
39	Phase II	2	Land Nth of Brickyard Cottages, Knightsfield Rd	Location unsuitable
43	Phase II	6	Land East of Dovefields Industrial Estate, Uttoxeter	Site unsuitable - physical problems would prevent development
46	Phase II	9	Land at Station Rd, Barton under Needwood	Location unsuitable
54	Phase II	17	West and East of Outwoods Lane and South of Field Lane, near Burton	Location unsuitable

SHLAA Ref	Previo Referer		Address	Reason for Exclusion
56	Phase II	19	Land at Spath, Uttoxeter	Location unsuitable
57	Phase II	20	Hawkins Lane, Burton upon Trent	Site to be retained for employment use
60	Phase II	23	Queens Hospital, Burton on Trent	Yield below threshold
63	Phase II	29	Land at Bond Street and Green Street, Burton	
72	Phase II	45	Drakelow Park	Site falls outside East Staffs boundary
81	Phase II	58	Royal Oak Public House, Wyggeston Street	Yield below threshold
82	Phase II	59	Rear of 14 Harbury Street, Burton upon Trent	Yield below threshold
85	Phase II	63	Land South of Derby Road and A38, Burton upon Trent	Site unsuitable - physical problems would prevent development
89	Phase II	67	Anson Court Car Park, Burton upon Trent	Yield below threshold
90	Phase II	70	Car Park, High Street, Burton upon Trent	Yield below threshold
92	Phase II	73	Land West of Wetmore Road, Burton upon Trent	Site to be retained for employment use
93	Phase II	74	Craythorne Golf Centre and Course, Burton upon Trent	Location unsuitable
101	Phase II	87	Land at Springfield, Stubby Lane, Marchington	Location unsuitable
102	Phase II	88	Toby's Hill, Draycott in the Clay	Location unsuitable
111	Phase II	110	South of Mill Street, Rocester	Yield below threshold
119	Phase II	122	Land at Hillfield Lane, Stretton	Site to be retained for employment use
128	Phase II	134	Youth Centre, Cornmill Lane, Tutbury	Yield below threshold
129	Phase II	3	Land Nth of Harehedge Lane, Burton	Duplicate Site
130	Phase II	4	Land Nth of Harehedge Lane, Burton	Duplicate Site
131	Phase II	5	Land West of Uttoxeter (Parks Fm)	Duplicate Site

SHLAA Ref	Previo Referer		Address	Reason for Exclusion
132	Phase II	30	28 Uxbridge Street, Burton	Yield below threshold
133	Phase II	33	Land to the rear and side of 99 Henhurst hill, Burton	Site unsuitable - physical problems would prevent development
134	Phase II	36	Primary Works, Thorney Lanes, Hoar Cross	Location unsuitable
135	Phase II	49	Rear of Sycamore Road, Mayfield	Yield below threshold
136	Phase II	67	Anson Court Car Park, Burton upon Trent	Yield below threshold
137	Phase II	69	Robins Cinema, George Street, Burton upon Trent	Yield below threshold
139	Phase II	106	Beamhill Garages, Burton	Yield below threshold
140	Phase II	111	Land at Riversfield Drive, Rocester	Yield below threshold
141	Phase II	113	Garage site, Main Street, Barton Under Needwood	Yield below threshold
142	Phase II	119	Land at New House, Main Street, Barton Under Needwood	Yield below threshold
143	Phase II	131	Site Adjacent to B5016, Woodhouses, Yoxall	Location unsuitable
144	Phase II	135	Land adjacent to Craythorne Road, nr Craythorne Farm, Rolleston on Dove	Yield below threshold
145			Land at Toby's Hill, Draycott in the Clay, Staffordshire	Location unsuitable
148			Land on Hopley Road, Anslow, Staffordshire	Yield below threshold
149			Land adjacent to 82 Hopley Road, Anslow, Burton upon Trent, Staffordshire	Yield below threshold
152			Needwood Sawmill, Draycott in the Clay, Staffordshire	Location unsuitable
153			New Lodge (Howitt House), Hanbury	Location unsuitable

SHLAA Ref	Previo Refere		Address	Reason for Exclusion
154			Manor Farm, Tutbury	Site unsuitable - physical problems would prevent development
155			Land south east of Manor Farm, Tutbury	Yield below threshold
161			Land at Houndhill, Marchington	Location unsuitable
162			Land at Swarbourn House, Sudbury Road, Yoxall	Location unsuitable
163	Phase II	HLAA 155	Land at Court Farm Lane, Branston, Burton upon Trent	Site unsuitable - physical problems would prevent development
168	Phase II	HLAA 160	Land West of Hanbury	Location unsuitable
173	Phase II	HLAA 165	Land adjacent to Manor Farm, Tutbury	
176	Phase II	HLAA 168	Grange Street, Burton upon Trent	Yield below threshold
177	Phase II	HLAA 169	Imex Business Park, Shobnall Road, Burton upon Trent	Site to be retained for employment use
181	Phase II	HLAA 173	Land off Dovecliffe Road, Burton upon Trent	Location unsuitable
182	Phase II	HLAA 174	Land North of Station Road, Rolleston on Dove	
184	PA/0806	4/014	The Roebuck Public House Dove Bank Uttoxeter	Yield below threshold
185	PA/1840	9/004	land off Crowberry Lane Barton under Needwood	Built
187	PA/08603/023		Land adj to YMCA Rangemore Street Burton upon Trent	Yield below threshold
188	PA/27350/001		Land corner of Princess Street/Edward Street Burton upon Trent	Yield below threshold
189	PA/17098/007		Redhill Lodge Hotel Stanton Road Stapenhill	Yield below threshold
191	PA/0280	2/012	Former Robins Cinema Guild Street Burton upon Trent	Yield below threshold

SHLAA Ref	Previous Reference	Address	Reason for Exclusion
192	PA/19479/016	Old Hall Farm and Old Hall Farm Cottage Dunstall Estate Dunstall	Location unsuitable
193	PA/28178/003	2 Lount Farm Cottages Lount Lane Anslow	Yield below threshold
194	PA/01156/035	91/93 (land rear of) Moor Street Burton upon Trent	Yield below threshold
195	PA/29062/001	181-182 Rosliston Road and 130-152 Cumberland Road Burton upon Trent	Built
196	PA/29092/002	Land at St Johns Square and Davies Drive, Uttoxeter	Built
197	PA/05416/010	Weaver Lodge Windsor Road Uttoxeter	Built
198	PA/25607/048	Dovefields Uttoxeter	Yield below threshold
199	PA/03035/008	Land at Henhurst Hill Garage Henhurst Hill Burton upon Trent	Yield below threshold
200	PA/03076/008	Land at rear of 8 to 36 Outwoods Street Burton upon Trent	Built
202	P/2005/00168	Former Duke Service Station, Corner of Moor Street and Cross Street	Yield below threshold
203	P/2005/00344	188 Henhurst Hill Burton Upon Trent	Yield below threshold
204	P/2005/00396	Land at the former Top Rank Club, Curzon Street	Yield below threshold
205	P/2005/00377	58 Heath Road, Burton Upon Trent	Yield below threshold
206	P/2005/00451	Land adjoining Barton Turns Marina, Off Station Road, Barton under Needwood	Location unsuitable
207	P/2005/00790	Old Telephone Exchange, Fyfield Road, Stapenhill	Yield below threshold
208	P/2005/00867	Mead Works, 137 Horninglow Street	Yield below threshold

SHLAA Ref	Previous Reference	Address	Reason for Exclusion
209	P/2005/00845	Land adjacent 47 Scalpcliffe Road Burton upon Trent	Yield below threshold
210	P/2005/00649	West Street Carpets, Guild Street, Burton upon Trent	Yield below threshold
211	P/2005/01293	Former Burton Albion Football Club, Eton Park	Yield below threshold
212	P/2005/00809	Land at junction of Shobnall Street and Dallow Street, Burton upon Trent	Built
213	P/2005/01169	Tutbury Crystal Glass Ltd, Burton Street, Tutbury	Built
214	P/2005/00928	Burton Albion Football Club, Eton Park,	Built
215	PA/12817/009	Land off Wyggeston Street Junction/Carver Road Burton upon Trent	Built
216	P/2005/00450	Burton Box Company Ltd, Burton Road	Yield below threshold
217	P/2005/01031	The Dower House & Dove Clinic, Brook Side, Rolleston on Dove	Built
218	P/2005/00471	Metoxal UK Ltd, Bond End, Yoxall	Location unsuitable
219	P/2005/00562	Red Gables, Bents Lane, Church Leigh	Built
220	P/2005/00664	Green Acre, Belmot Road, Tutbury	Yield below threshold
221	P/2005/00773	50 Berry Hedge Lane, Winshill,	Yield below threshold
222	P/2005/00929	207 to 209 Station Street, Burton upon Trent	Yield below threshold
223	PA/08137/012	50 Monk Street Tutbury	Yield below threshold
224	P/2006/00645	Land at St John's Square, Uttoxeter	Built
225	P/2007/00128	Former Bend Oak House Site, Hawfield Lane, Winshill	Built
226	P/2006/01337	Goat Maltings, Anglesey Road,	Yield below threshold

SHLAA Ref	Previous Reference	Address	Reason for Exclusion
227	P/2007/00620	Balance House Nursing Home, Balance Street	Yield below threshold
228	P/2006/01226	10 Birches Close, Stretton	Yield below threshold
229	P/2009/00055	1-3 Drovers Close, Uttoxeter	Yield below threshold
231	P/2007/01506	Land off Horninglow Road, Burton upon Trent	Duplicate Site
232	P/2007/01457	Land at Hornton Road, Burton upon Trent	Built
233	P/2006/01482	Riversfield Drive Estate, Rocester	Built
234	P/2007/01475	Birdsgrove House, Mayfield Road	Location unsuitable
235	P/2006/00965	Land off Town Meadows Way, Uttoxeter	Built
236	P/2006/01912	Site at 48, 49 and 50 Park Street, Burton	Yield below threshold
237	P/2007/00030	Land Adjacent Model Dairy Farm, Violet Way	Yield below threshold
238	P/2008/00179	Barleyfields Development, Horninglow Road North	Built
239	P/2006/01153	18 and 20 Marlpit Lane, Denstone, ST14 5HH	Yield below threshold
240	P/2007/00551	Junction of Evershed Way, Uxbridge Street, Alma Street, Burton	Yield below threshold
241	P/2008/00408	109 Alexandra Road, Winshill	Yield below threshold
242	P/2008/00762	Land at junction of Horninglow Street and Guild Street, Burton	Yield below threshold
243	P/2006/01572	Cattle Market, Smithfield Road, Uttoxeter	Built
244	PA/01723/035	Land fronting Evershed Way, Heritage Brewery, Goat Maltings Burton	Built
245	P/2007/00575	49, 50 51-52 Horninglow Road North, Burton	Yield below threshold
246	P/2007/01392	Former JB Kind Premises, Shobnall Street	Built

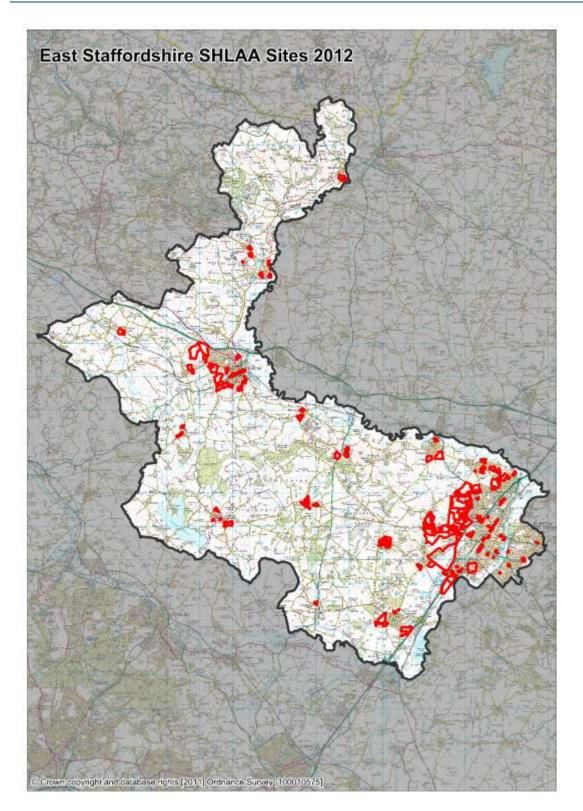
SHLAA Ref	Previous Reference	Address	Reason for Exclusion
247	P/2009/00596	66 Stanton Road, Burton	Yield below threshold
248	P/2007/01344	Former Robins Cinema, Guild Street,	Yield below threshold
249	P/2008/00018	Wychnor Bridges Farm, Wychnor, Burton	Location unsuitable
250	P/2009/00457	Yoxall Lodge Barns, Scotch Hill Road, Newchurch	Yield below threshold
251	P/2009/00204	Heritage Brewery, Anglesey Road, Burton	Built
252	P/2007/01133	Barley Fields, Former BTR Silvertown Ltd, Horninglow Road	Built
253	P/2005/01434	The Boathouse Inn The Dingle,Stapenhill	Yield below threshold
254	P/2006/00943	The Old Chapel, Main Street, Branston	Yield below threshold
255	P/2006/00010	Grants Yard, Station Street, Burton	Yield below threshold
256	P/2006/00006	The Station Hotel, 39 Borough Road, Burton	Built
257	P/2006/00057	Yard at 39 Park Street, Burton	Yield below threshold
258	P/2006/00238	110 & 111 Woods Lane, Stapenhill, Burton	Built
259	P/2008/01537	Barton Marina, Barton under Needwood	Location unsuitable
260	CU/00447/004	Coach House Rear of Woodgate House Wood Lane Uttoxeter	Yield below threshold
261	CU/10637/012	Corner House Main Road Ellastone	Yield below threshold
262	CU/16253/042	The Old Post Office New Street Burton upon Trent	Yield below threshold
263	CU/06941/014	The Station Hotel 29 Borough Road Burton upon Trent	Built
264	CU/01416/022	Greensmiths Mill Newton Road Burton upon Trent	Built
265	P/2005/00225	Orchard Barn, School Lane, Rolleston	Yield below threshold

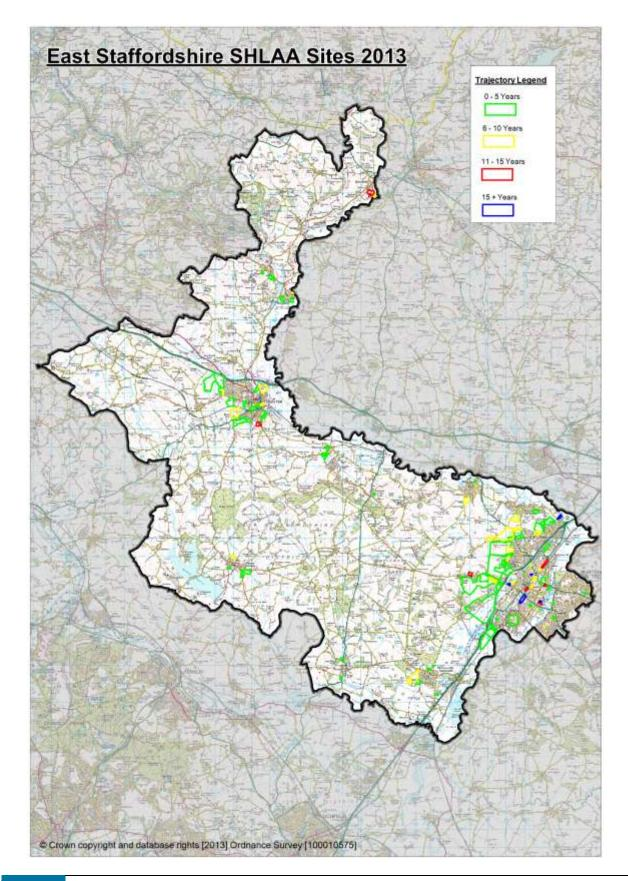
SHLAA Ref	Previous Reference	Address	Reason for Exclusion
266	P/2005/01137	Newbuildings Farm, Newton, Admaston	Location unsuitable
268	OU/29237/001	adj. 25 Byrds Lane Uttoxeter	Yield below threshold
269	OU/16416/011	Springlands Toothill Road Uttoxeter	Yield below threshold
270	OU/29076/001	6 The Green Barton under Needwood	Yield below threshold
271	OU/16777/004	Land rear of 3 -9 Oxford Street Burton upon Trent	Yield below threshold
272	OU/14850/006	Garden at 4 Ashbourne Road Uttoxeter	Yield below threshold
273	OU/06324/003	Thornton Precision Welding King Street Burton upon Trent	Yield below threshold
274	OU/03969/008	Land off Hunter Street Burton upon Trent	Yield below threshold
275	P/2005/00148	Land off James Brindley Way, Burton	Yield below threshold
276	P/2005/00158	Heathlands Grange, Short Street, Burton	Built
277	P/2005/00217	Land to the rear of, Briggs House Derby Street Burton	Duplicate Site
279	P/2005/00493	Land and Premises 61 to 73, Smithfield Road, Uttoxeter	Yield below threshold
280	P/2005/00871	Belvedere Road Burton upon Trent	Duplicate Site
281	P/2005/01070	Burton Beer Mats, Moor Street, Burton	Site to be retained for employment use
282	P/2005/00598	151A Princess Street, Burton	Yield below threshold
283	P/2005/00742	Old Shell Petrol Station, Forest Road, Burton	Yield below threshold
284	P/2005/01030	96A Sydney Street, Burton	Yield below threshold
285	P/2005/01144	Land at Derby Street Burton	Duplicate Site
286	P/2005/00764	Land adjacent 7 Stanton Road, Burton	Yield below threshold

SHLAA Ref	Previous Reference	Address	Reason for Exclusion
287	P/2005/00768	land adjacent 95 /101 Main Street Branston	Yield below threshold
288	P/2006/00628	2 Brizlincote Lane and land at 98 Ashby Road, Burton	Built
289	P/2006/00598	Land off Shakespeare Road, Burton	Yield below threshold
290	P/2006/00662	61 - 62 Horninglow Road, Burton	Yield below threshold
291	P/2006/00253	Bartrams Joinery Edward Street Burton	Yield below threshold
292	P/2008/00898	Derby Street Auction Rooms, 138 Derby Street, Burton	Yield below threshold
293	P/2009/00483	Parkside , 73 Stone Road, Uttoxeter	Yield below threshold
294	P/2008/00005	27-28 Uxbridge Street Burton	Yield below threshold
295	P/2008/01156	Nelson Inn, Nelson Street, Burton	Yield below threshold
296	P/2007/01082	Woodside House, Church Road, Rolleston	Yield below threshold
297	P/2007/00288	60-62 Queen Street, Burton	Yield below threshold
299	P/2009/00498	Part of the Old Telephone Exchange, Fleet Street, Burton	Yield below threshold
300	P/2008/00326	Uttoxeter Highways Depot, Hockley Road, Old Knotty Way	Yield below threshold
301	P/2008/01420	Builders yard adjacent to 21 Hunter Street, Burton	Yield below threshold
302	P/2007/01059	Bamford Works, Pinfold Street, Uttoxeter	Duplicate Site
303	P/2006/00816	Adjacent 85 Eton Road and between 96 and 97 Sydney Street, Burton	Yield below threshold
304	P/2006/00862	Land adjacent 98 Ashby Road, Burton	Yield below threshold
305	P/2006/00003	Heathfield House, 26 New Road, Uttoxeter	Yield below threshold

SHLAA Ref	Previous Reference	Address	Reason for Exclusion				
306	P/2005/01643	Racecourse Access Wood Lane, Uttoxeter	Duplicate Site				
307	P/2006/00118	W J Howard Transport Ltd Clays Lane, Branston	Duplicate Site				
308	P/2006/00191	Land adjacent 56 Highwood Road, Uttoxeter	Yield below threshold				
309	P/2009/00393	11 and 12 Tutbury Road, Burton	Yield below threshold				
310	PC/19093/012	Tudor House Tutbury Road Needwood	Location unsuitable				
311	PC/02963/008	Land at rear of 152 Bitham Lane Stretton	Yield below threshold				
312	P/2007/00201	Land at Narrow Lane, Denstone	Built				
313	RM/01013/010	Land off St Matthews Street Burton upon Trent	Built				
314	RM/18847/016	Land off Cheadle Road Uttoxeter	Built				
315	RM/01542/025	Marshment Garden Centre Forest Road Burton	Built				
316	RM/00355/016	Cameron Way, Orchard Street Burton upon Trent	Built				
317	P/2005/01034	Land adjacent Holly Road, Uttoxeter	Built				
318	P/2008/00393	The Wharf, Park Street, Uttoxeter	Built				
319	P/2007/01616	Land at junction of Horninglow Road and Dallow Street, Burton	Built				
320	P/2008/00906	Land off Hornton Road, Burton upon Trent	Duplicate Site				
321	P/2006/01216	Former Heathlands Grange, Short Street, Stapenhill	Duplicate Site				
322	P/2006/00111	Land at Withington Green, Withington	Yield below threshold				
323	Phase I 7	Horninglow Road North, Burton	Yield below threshold				
324	Phase I 27	Scalpcliffe Road, Burton on Trent	Yield below threshold				
325	Phase I 36	Stanton Road, Burton on Trent	Yield below threshold				

SHLAA Ref	Previo Referer		Address	Reason for Exclusion
326	Phase I	40	Bridgford Avenue, Burton on Trent	Yield below threshold
327	Phase I	45	Rosliston Road, Burton on Trent	Yield below threshold
328	Phase I	48	Horninglow Street, Burton on Trent	Yield below threshold
329	Phase I	50	Guild Street, West Street Carpets, Burton on Trent	Yield below threshold
330	Phase I	55	Berryhedge Youth Centre, Burton on Trent	Yield below threshold
331	Phase II	48	Forest Road, Barton Gate	Yield below threshold
332	N/A		Radhurst Grange, 78 Main Street	Part of site is listed building - remainder yield below threshold
335	N/A		County Grounds, Aviation Lane, Burton Upon Trent	Yield below threshold
336	N/A		Land at Outwoods Lane, Burton Upon Trent	Duplicate Site
342	N/A		Land at and adjoining Hill Top Farm, Anslow	Location unsuitable
345	N/A		Land along Bramshall Road, Bramshall	Location unsuitable
347	N/A		Land adj to Barn End, Houndhill, Marchington	Yield below threshold
351	N/A		Land at Bridgford Avenue, Branston	Yield below threshold
352	N/A		Land at Bradmore Road, Burton	Yield below threshold
353	N/A		Land at Shakespeare Road, Burton	Yield below threshold
354	N/A		Land at Shakespeare Road, Burton	Yield below threshold
358	N/A		Land along the B5017, Marchington (Hayes Logistics)	Location unsuitable
362	N/A		Land to the East of Church Leigh	Yield below threshold





APPENDIX F – SITE PROFORMAS

A blank proforma is detailed below. The completed proformas for each site can be found in the accompanying file.

Site Address				Ref
Size		Yield		
Map/Pictures				
The way is reproduced from Order and a provide Const. Was in a Communication of	lan ny salaria a Chille presidental Chiesen Java nahihana a Ches Lianza Ka 1000 (2011) (2011)	ng ng Cafalitat Ma Castalianat Kashida at si Saba	nny Office, O Gener Capping St. Deutificeter Stepped	an Sana le Margan Crance
Summary				
Deliverable?		D evelo pable?		
Suitable	Available	A chi evable	Const rain ts	
and the second				
Can constraints be ove In what timeframe?	ercomer			
	end ed mix of units? Type/ten	ure?		
When is the site likely	v to be developed?			
0-5 years	6 - 10 years	11-15 years	15 + years	
What will the build ra	te be?			
Existing local planning	g policy			
_	-			

<u></u>								
Are there any national policy restrictions?								
eg national designations, conservation area, listed building, environmental protection								
Are there any physical problems on site which would affect residential development?								
e.g tapography, contamination, pollution, access, infrastructure, rivers								
Would residential development have an impact on the surrounding area?								
e.g. on neighbouring uses, landscape, character, conservation area, listed buildings etc								
What is the environment like around the site?								
e.g would the surrounding area/uses have a detrimental impact on a residential environment								
Constraints - are there any issues that would prevent residential use?								
Are there likely to be any impacts on the viability of development in relation to the following;								
Market factors								
Would development be viable? Would units sell!? Is there sufficient market in this location, would type of unit be restricted?								
Cost factors								
would there be any casts such as affordable housing, Section 106, norm al or abnorm al casts which would affect viability?								
Delivery factors								
is delivery on site realistic? Would the development be phased? What would the build out rate be?								
Is the landown er of the site known?								
Are there any existing leases/ownership issues/multiple land owners?								
Is there intention to develop or sell the site?								
When? 0-5 years 6-10 years 11-15 years 15 + years								
Are there any planning applications relating to residential use on the site?								
What for?								
What is the current use of the site/ are there any existing buildings?								
What was the previous use of the site								
What uses suround the site, what is the character of the area?								

Site Reference	Address	Size of Site	Yield	Suitable	Available	Achievable	Deliverable	Developable	Timescale	2013/14	2014/15	2015/16	2016/17	2017/18	2018/19	2019/20	2020/21	2021/22	2022/23	2023/24	2024/25	2025/26
8	Derby Street	2.86	86	Yes	No	Yes	No	Yes	6 - 10 years						25	25	25	11				
10	Shobnall Rd	1.02	31	Yes	No	No	No	Yes	15 + years													
13	Curzon Street, Burton	1.8	54	Yes	No	Yes	No	Yes	11 - 15 years										25	25	4	
15	Vancouver Drive	0.65	20	Yes	No	Yes	No	Yes	0 - 5 years			5	15									
16	Queen Street	1.2	36	Yes	Yes	No	No	Yes	0 - 5 years					25	11							
18	Watson Street	0.49	15	Yes	Yes	No	No	Yes	6 - 10 years					= 0	15	50	50		50			
	Branston Depot	25.21	483	Yes	Yes	No	No	Yes	0 - 5 years			25	50	50	50	50	50	50	50	50	50	8
22 23	Lynwood Rd Fleet Street	0.72 0.51	22 15	Yes Yes	Yes No	Yes No	Yes	Yes Yes	0 - 5 years			5	17									
23	Bond Street	0.51	22	Yes	Yes	No	No No	Yes	15 + years 11 - 15 years											5	17	
	Hollyhock Lane	0.75	0	Yes	Yes	Yes	No	Yes	0 - 5 years												17	
29	Horninglow Street, Middle Yard	1.48	44	Yes	No	Yes	No	Yes	11 - 15 years											25	19	
	Dallow St/Victoria Rd	0.46	14	Yes	No	No	No	No	15 + years											-	-	
31	Crown Industrial Estate	6.32	190	Yes	No	No	No	No	15 + years													
32	JCB Sites	6.76	257	Yes	Yes	Yes	Yes	Yes	0 - 5 years			40	40	40	40	40	40	17				
33	Brookside Rd Uttoxeter	2.8	84	Yes	Yes	Yes	No	Yes	6 - 10 years						25	25	34					
38	Land Rear of the Homestead, Henhurst Hill, Burton	3.16	40	Yes	Yes	Yes	No	Yes	11 - 15 years											15	25	
40	Land Nth of Harehedge Lane, Burton	19.01	500	Yes	Yes	Yes	Yes	Yes	0 - 5 years				40	40	40	40	40	40	40	40	40	40
41	Land Nth of Harehedge Lane, Burton		0	Yes	Yes	Yes	Yes	Yes	0 - 5 years													
42	Land West of Uttoxeter (Parks Fm)	64.62	518	Yes	Yes	Yes	No	Yes	0 - 5 years				60	60	60	60	60	60	60	60	38	
44	Land West of the A38 (Lawns Farm)	164.8	2580	Yes	Yes	Yes	Yes	Yes	0 - 5 years			50	125	135	135	135	135	135	135	135	135	135
45	Land at Forest Rd	0.51	15	Yes	Yes	Yes	Yes	Yes	0 - 5 years		15				25	25	50	50	50			
47	Land at Belmot Road, Tutbury	8.5	255	Yes	Yes	Yes	No	Yes	6 - 10 years						25	25	50	50	50	55		
48	Land off Bramshall Road, Uttoxeter	6.08	182	Yes	Yes	Yes	Yes	Yes	0 - 5 years				20	20	20	20	20	20	20	20	22	
49	Land North of Beamhill Road, Burton		0	Yes	Yes	Yes	Yes	Yes	0 - 5 years													
50	Land at St Mary's Drive, Stretton	1.28	38	Yes	Yes	Yes	Yes	Yes	0 - 5 years		25	13										
51	Land to the North West of Barton under Needwood	5.1	153	Yes	Yes	Yes	Yes	Yes	0 - 5 years		25	25	50	53								
52	Land at Dovecliffe Rd (26 Dovecliffe Rd) Stretton	2.28	68	Yes	No	Yes	No	Yes	15 + years													
53	Land at Hazelwalls Farm, (off B5013), Uttoxeter	19.7	591	Yes	Yes	Yes	Yes	Yes	0 - 5 years			25	25	50	50	50	100	100	100	91		
55	Land west of Uttoxeter, Parks Farm Upper Outwoods Farm, Beamhill Rd,		0	Yes	Yes	Yes	No	Yes	0 - 5 years													
61	Anslow		0	No	Yes	Yes	No	No	Not developable													
	Outwoods Hospital Site, Burton	1.11	33	Yes	Yes	Yes	Yes	Yes	6 - 10 years						10	23						
	Bond Street and Green Street	0.41	12	Yes	Yes	Yes	No	Yes	11 - 15 years		25	22							12			
64	Jacks Lane, Marchington Land Rear of Forest Road, Burton	1.61	48	Yes Yes	Yes Yes	Yes Yes	Yes	Yes Yes	0 - 5 years 6 - 10 years		25	23										
65 66	Sports Field, Rolleston	6.02	100	Yes	Yes	Yes	No Yes	Yes	0 - 5 years				40	40	20							
67	Land South of Demontfort Way	4.11	100	Yes	No	Yes	No	Yes	11 - 15 years				40	40	20				25	25	50	23
68	Land South of Beamhill Road, Burton	81.07	950	Yes	Yes	Yes	Yes	Yes	0 - 5 years		40	40	80	80	80	80	80	80	80	80	80	80
69	Land North of Beamhill Road, West of Tutbury Road, Burton	45.35	680	Yes	No	Yes	No	Yes	6 - 10 years						50	50	100	100	100	100	100	80
70	Land South of Field Lane		0	No	Yes	Yes	No	No	Not developable													
71	Land south of Henhurst Hill/Postern Rd		0	No	Yes	Yes	No	No	Not developable													
	Land at Craythorne Road, Rolleston	1.23	37	No	Yes	Yes	No	No	Not developable													
74	Northfield Avenue, Rocester	2.26	68	No	Yes	Yes	No	No	Not developable													
75	Reservoir Road, Burton upon Trent	2.37	71	Yes	No	No	No	No	Not developable													

	8(3: 5, 2(3(
	54 2(3(
	20 30
	30
	1
	483
	22
15	1
	22
	(
14	44 14
190	190
	25
	84
	4(
40 40 20	500
	(
	518
135 135 920	
	2580
	1! 25!
	182
	(38
	153
68	68
	59:
	(
	(
	33
	1
	48
	(
	100
70	123
70	950
	68) (
	(
	(
	(
	(

86 31 54 20 36 15 483 22 15 22 0 44 14 190 257	Is it GF/BF Brown Brown Green Brown Brown Green Brown Brown Brown Brown Brown Brown Brown Brown Brown
40	Green
500	Green
0	Green
518	Green
	Green
	Green Green
182	Green
-	Green Green
153	Green
68	Green
591	Green
0	Green
33 12 48 0 100	Green Brown Brown Green Green Green Green
950	Green
	Green Green
0	Green
-	Green Green
0	Green

Site Reference	Address	Size of Site	Yield	Suitable	Available	Achievable	Deliverable	Developable	Timescale	2013/14	2014/15	2015/16	2016/17	2017/18	2018/19	2019/20	2020/21	2021/22	2022/23	2023/24	2024/25	2025/26
	Hopley Road, Burton upon Trent		0	No	No	Yes	No	No	Not developable													
77	Postern Road, Burton upon Trent	0.36	10	Yes	Yes	Yes	Yes	Yes	0 - 5 years		10											
78	Kitling Greaves Lane, Burton upon Trent		0	Yes	No	Yes	No	Yes	6 - 10 years													
79	Henhurst Ridge, Burton upon Trent	1.3	39	No	No	Yes	No	No	Not developable													
80	Aviation Lane, Burton upon Trent		0	No	No	Yes	No	No	Not developable													
83	Land North of Beamhill Road, East of Longhedge Lane, Burton		0	No	Yes	Yes	No	No	Not developable													
84	North of Allens Lane, Marchington	2.8	84	Yes	Yes	Yes	Yes	Yes	0 - 5 years		25	25	34									
86	Beech Lane, Burton	5.09	300	Yes	Yes	Yes	No	Yes	0 - 5 years			40	40	40	40	40	40	40	20			
87	Redhouse Farm, Burton upon Trent		0	Yes	Yes	Yes	Yes	Yes	0 - 5 years													
	Little Burton East, Derby Road, Burton upon Trent	0.89	27	Yes	No	No	No	No	Not developable													
91	Land North of Forest Road, Burton upon Trent		0	Yes	No	Yes	No	Yes	Not developable													
94	Shobnall Sports and Social Club, Burton upon Trent	1.67	50	Yes	Yes	Yes	Yes	Yes	6 - 10 years						25	25						
	Land South of Bramshall Road, inc Ryecroft Farm, Uttoxeter	15.3	459	Yes	Yes	Yes	Yes	Yes	0 - 5 years			25	50	50	50	100	100	84				
96	Land South of Bramshall Road, adj. Ryecroft Lodge, Uttoxeter	3	90	No	Yes	Yes	No	No	Not developable													
97	Land south of Wood Lane, Uttoxeter	4	120	Yes	Yes	Yes	Yes	Yes	0 - 5 years			25	25	50	20							
99	Old Citroen Garage, Horninglow Road, Burton on Trent	0.81	24	Yes	Yes	Yes	No	Yes	6 - 10 years						10	14						
100	Land East of Highwood Road, Uttoxeter		0	Yes	Yes	Yes	Yes	Yes	0 - 5 years													
	Five Lands Allotments, Stapenhill	1.24	37	Yes	Yes	Yes	Yes	Yes	0 - 5 years			12	25									
104	Land South East of Church Leigh	2.73	82	No	Yes	Yes	No	No	Not developable													
105	Land at Hollybush Road, Newborough	0.4	12	No	Yes	Yes	No	No	Not developable													
	Land at Pipehays Lane, Draycott in the Clay	0.59	18	Yes	Yes	Yes	Yes	Yes	0 - 5 years		18											
	Land North of Forest Road, South of Field Land and East of Outwoods Lane	127.5	1912	Yes	Yes	Yes	Yes	Yes	0 - 5 years		50	50	100	100	100	100	100	100	100	100	100	100
108	Land at Rangemore	23.92	718	No	Yes	Yes	No	No	Not developable													
109	Land at Tatenhill	4.36	131	No	Yes	Yes	No	No	Not developable													
110	The Beeches and Land Adjacent Mill Street, Rocester	2.6	78	Yes	Yes	Yes	Yes	Yes	0 - 5 years		25	25	28									
112	Land at Main Street, Rocester	4.1	123	Yes	Yes	Yes	Yes	Yes	0 - 5 years		25	25	25	25	23							
114	Land east of Hopley Road between Henhurst Hill and Anslow	31	930	No	Yes	Yes	No	No	Not developable													
115	Land between Bag Lane and Jacks Lane, Marchington	2.05	62	Yes	Yes	Yes	Yes	Yes	0 - 5 years		25	25	12									
116	Land at Ashbrook Lane, Abbots Bromley	10.6	318	Yes	Yes	Yes	Yes	Yes	0 - 5 years		25	25	50	50	50	50	50	18				
117	Land at Outwoods Lane, Burton upon Trent		0	No	Yes	Yes	No	No	Not developable													

Total dv	15 yrs+	2027/28	2026/27
-			
3			
-			
4			
1			
-			
-			
19	712		100
-			
1			
. 3			
J			

0	Is it GF/BF Green Green
0	Green
	Green Green
0	Green
	Green Brown
0	Green
0	Brown
0	Green
50	Brown
459	Green
0	Green
120	Green
24	Brown
0	Green
	Green Green
0	Green
18	Green
0	Green Green Green
	Green Green
0	Green
62	Green
318	Green

0 Green

Site Reference	Address	Size of Site	Yield	Suitable	Available	Achievable	Deliverable	Developable	Timescale	2013/14	2014/15	2015/16	2016/17	2017/18	2018/19	2019/20	2020/21	2021/22	2022/23	2023/24	2024/25	2025/26
118	Land at the rear of 61 Stafford Road, Uttoxeter	0.71	21	Yes	Yes	Yes	Yes	Yes	0 - 5 years		21											
120	Land off Wood Lane, Uttoxeter Racecourse	0.52	16	Yes	Yes	Yes	Yes	Yes	0 - 5 years				16									
121	Land at Woodland Barn Nurseries, Abbots Bromley		0	Yes	Yes	Yes	Yes	Yes	0 - 5 years													
122	Land at Craythorne Road, Rolleston	3.4	102	No	Yes	Yes	No	No	Not developable													
123	Land fronting Branston Road, Tatenhill	9.6	288	No	Yes	Yes	No	No	Not developable													
124	Land at Eyes Farm, Rocester	0.53	16	Yes	Yes	Yes	No	Yes	6 - 10 years						16							
125	Land at Henhurst Hill, Burton	107.6	1605	Yes	Yes	Yes	Yes	Yes	0 - 5 years			50	50	100	100	100	100	100	100	100	100	100
127	Short Street Community Infants School, Stapenhill, Burton	0.5	15	Yes	Yes	Yes	No	Yes	6 - 10 years						15							
138	Land at Stubby Lane, Draycott in the Clay	0.36	11	No	Yes	Yes	No	No	Not developable													
146	Land adjacent to All Saints Church, Church Leigh,	7.52	226	No	Yes	Yes	No	No	Not developable													
147	Land adjoining the Vicarage, Mayfield	0.34	10	No	Yes	No	No	No	Not developable													
150	Leyfields Farm, Henhurst Hill, Burton	0.45	14	No	Yes	Yes	No	No	Not developable													
151	Land off Coneygree Lane, Church Mayfield	7.54	226	Yes	Yes	No	No	Yes	11 - 15 years											25	25	50
154	Land at Manor Farm Tutbury	0.56	17	Yes	Yes	Yes	Yes	Yes	0 - 5 years			10	7									
156	Land adjacent to Council Houses, Kingstone, Uttoxeter	2.4	72	No	Yes	Yes	No	No	Not developable													
157	Land adjacent to Cherry Trees, Kingstone, Uttoxeter	0.89	27	No	Yes	Yes	No	No	Not developable													
158	Land along Potts Lane, Kingstone, Uttoxeter	3.22	97	No	Yes	Yes	No	No	Not developable													
159	Land South of Walford Road, Rolleston on Dove, Staffordshire	7.53	226	No	Yes	Yes	No	No	Not developable													
160	Land at Stubwood, Uttoxeter	0.46	14	No	Yes	Yes	No	No	Not developable													
164	Mayfield House, Mayfield,	0.71	21	Yes	Yes	Yes	No	Yes	6 - 10 years						21							
165	Mayfield Yarns Yard, Mayfield,	0.76	23	Yes	Yes	Yes	No	Yes	6 - 10 years						23							
166	Land between Church Lane and Yoxall Road, Newborough	4.69	141	No	Yes	Yes	No	No	Not developable													
167	Land at Yoxall Road, Newborough	0.98	29	No	Yes	Yes	No	No	Not developable													

			_
026/27	2027/28	15 yrs+	Total dwe
			2:
			10
			(
			(
			(
100		505	10 160
100			100
			(
			(
50		26	. (
50	50	26	220 1
			- (
			(
			(
			2: 2:
			(
			(

al dwell	ls it GF/BF
21	Green
16	Brown
0	Brown
0	Green
16	Green Green
1605	Green
15	Brown
0	Green
0	Green
0	Green
0	Brown
226	Green
	Green
0	Green
24	Green
21	Brown Brown
23	DIOWII
0	Green
0	Green

Site Reference	Address	Size of Site	Yield	Suitable	Available	Achievable	Deliverable	Developable	Timescale	2013/14	2014/15	2015/16	2016/17	2017/18	2018/19	2019/20	2020/21	2021/22	2022/23	2023/24	2024/25	2025/26
169	Land East of Newborough	3.96	119	No	Yes	Yes	No	No	Not developable													
170	Land West of Newborough	5.27	158	No	Yes	Yes	No	No	Not developable													
171	Land East of Draycott	9.98	299	No	Yes	Yes	No	No	Not developable													
172	Land West of Draycott-in-the-Clay	8.49	255	No	Yes	Yes	No	No	Not developable													
173	Land adjacent to Manor Farm Tutbury	2.3	69	No	Yes	Yes	No	No	Not developable													
174	Land at Bramshall, Uttoxeter	7.31	219	Yes	Yes	Yes	No	Yes	Not developable			25	25	2								
	Land at Oak Road, Denstone Land North of Stretton, Burton upon	3.47	52	Yes	Yes	Yes	Yes	Yes	0 - 5 years			25	25	2								
178	Trent	33.53	336	Yes	Yes	Yes	Yes	Yes	0 - 5 years		25	25	50	50	50	50	50	36				
179	Land West of Dove Way, Uttoxeter	4.04	105	Yes	Yes	Yes	No	Yes	0 - 5 years				40	40	25							
182	Land North of Station Rd, Rolleston on Dove	2.03	61	No	Yes	Yes	No	No	Not developable													
183	Land along the B5017, Marchington	3.13	94	Yes	Yes	Yes	Yes	Yes	0 - 5 years		25	25	25	19								
186	Land South of Main Street Branston	43.39	660	Yes	Yes	Yes	No	Yes	0 - 5 years				30	60	60	60	60	60	60			
201	107 Station Street, Burton	1.55	74	Yes	Yes	No	No	Yes	6 - 10 years						25	25	24					
230	Rider House Stapenhill Road Burton	0.67	67	Yes	Yes	Yes	Yes	Yes	0 - 5 years		25	25	17									
278	20-24 Dovecliff Road Stretton Burton	0.39	12	Yes	Yes	Yes	Yes	Yes	0 - 5 years			12										
333	Land at Hardy Close, Barton under Needwood	0.89	22	Yes	Yes	Yes	Yes	Yes	0 - 5 years		10	12										
334	Land at Stone Road, Uttoxeter	3.96	100	Yes	Yes	Yes	Yes	Yes	0 - 5 years				40	40	20							
337	Manor Farm, Court Farm Lane / Mai n Road	1.7	51	Yes	Yes	Yes	Yes	Yes	0 - 5 years			25	26									
338	Land at Knowles Hill, Rolleston on Dove	0.51	15	Yes	Yes	Yes	Yes	Yes	0 - 5 years		15											
339	Land at Dunstall Road, Barton under Needwood	0.41	12	Yes	Yes	Yes	Yes	Yes	0 - 5 years		12											
340	Land at Radhurst, Barton under Needwood	1.5	25	Yes	Yes	Yes	Yes	Yes	0 - 5 years		10	15										
341	Roycroft Lodge, Uttoxeter	3.1	93	No	Yes	Yes	No	No	Not developable													
	Land at Derby Road, Burton on Trent (Graham Fletcher Coaches)	0.39	11	Yes*	Yes	No	No	Yes	6 - 10 years								11					
	Barton Park Farm, Barton under Needwood	21.7	250	Yes	Yes	Yes	No	Yes	6 - 10 years						25	50	50	50	50	25		
345	Land along Bramshall Rd, Bramshall, Uttoxeter Land at Bitham Lane, Stretton	2.56	76	No	Yes	No	No	No	Not developable													
346	Land at Bagots View, Abbots Bromley	4.46	134	Yes	Yes	Yes	No	Yes	6 - 10 years						25	50	50	9				
348	Blounts Green Farm, Stafford Road,	3.15	95	Yes	Yes	Yes	No	Yes	6 -10 Years						25	50	20					
349	Uttoxeter	19.38	435	Yes	Yes	Yes	No	Yes	6 - 10 years						25	50	50	50	50	50	50	50
350	Site West of Sudbury Road, Yoxall	2.37	50	Yes	Yes	Yes	Yes	Yes	0 - 5 years		25	25										
	Land South of Thyme House, Abbots Bromley Land North of DeMontfort Way, Uttoxeter	1.03	30	Yes	Yes	Yes	Yes	Yes	0 - 5 years				15	15								
356	Land North of Demonstront Way, Uttoxeter	0.5	15	Yes	Yes	Yes	Yes	Yes	0 - 5 years			15										
357	Land at Derby Road, Burton on Trent	1.01	20	Yes	Yes	Yes	Yes	Yes	0 - 5 years		20											
359	(Tile store, Kwik Fit and adjacent land)	0.97	29	Yes*	Yes*	Yes	No	Yes	6 - 10 years							25	4					
360	Land at Derby Road, Burton on Trent (Rykneld Metals)	0.45	13	Yes*	Yes*	Yes	No	Yes	6 - 10 years									13				
361	Former Bargates land	2.83	100	Yes	Yes	Yes	No	Yes	0 - 5 years					30	30	30	10					
363	Land to the South East of Church Leigh	0.51	10	No	Yes	Yes	No	No	Not developable													
364	Land off Park Hall Lane, Church Leigh	0.41	10	No	Yes	Yes	No	No	Not developable													
365	Land to the North of Church Leigh	2.63	40	No	Yes	Yes	No	No	Not developable													
366	Land off Bondfield Lane, Yoxall	1.41	42	Yes	Yes	Yes	Yes	Yes	0 - 5 years				12	30								

2026/27	2027/28	15 yrs+	Total dwell Is it GF/BF
			0 Green
			0 Green
			0 Green
			0 Green
			0 Green
			0 Green
			52 Green
			336 Green
			105 Brown
			0 Green
			94 Green
			390 Green
			74 Brown
			67 Brown
			12 Green
			22 Green
			100 Green
			51 Green
			15 Green
			12 Green
			25 Green
			Green
			11 Brown
			250 Green
			134 Green
			95 Green
50		10	⁴³⁵ Green
			50 Green
			30 Green
			15 Green
			20 Green
			29 Brown
			13 Brown
			100 Brown
			0 Green
			0 Green
			0 Green
			42 Green

s+	Total dwel	ls it GF/BF
	0	Green
		Green
	0	Green
	0	Green
	0	Green
		Green
	52	Green
	336	Green
	105	Brown
	0	Green
	94	Green
		Green
	74	Brown
	67	Brown
	12	Green
		Green
	100	Green
	51	Green
	15	Green
	12	Green
		Green Green
		Brown
	250	Green
	134	Green
	95	Green
		Green
	30	Green
	15	Green
	20	Green
		Brown
		Brown
		Brown
	0	Green
		Green
		Green Green
	42	Ureen

Site Reference	Address	Size of Site	Yield	Suitable	Available	Achievable	Deliverable	Developable	Timescale	2013/14	2014/15	2015/16	2016/17	2017/18	2018/19	2019/20	2020/21	2021/22	2022/23	2023/24	2024/25	2025/26
367	Land off Dove Street, Ellastone	1.67	50	No	Yes	Yes	No	No	Not developable													
368	Land South of Forest Road, Burton	7.51	225	No	Yes	No	No	No	Not developable													
369	Land at The Croft, College Road, Denstone	1.24	37	Yes	Yes	Yes	Yes	Yes	0 - 5 Years				10	27								
370	Land to the south of Denstone	1.5	45	Yes	Yes	Yes	Yes	No	0 - 5 Years					15	30							
371	Land adjacent Weaverslake Drive, Yoxall	0.3	10	Yes	Yes	Yes	Yes	Yes	0 - 5 Years		5	5										
372	Derby Rd, Uttoxeter	12.79	150	Yes	Yes	Yes	No	Yes	6 - 10 years							15	30	30	30	30	15	
373	Reservoir adjacent to Reservoir Rd, Burton	3.66	109	No	No	No	No	No	Not developable													
374	Covered (Redundant) Resevoir, Bramshall Rd, Bramshall	0.48	14	No	Yes	No	No	No	Not developable													
375	Knowles Hill, Rolleston	10.85	325	Yes	Yes	Yes	Yes	Yes	6 - 10 years						30	60	60	60	60	55		
376	Tutbury Road - extended allocation	5.94	178	Yes	Yes	Yes	Yes	Yes	6 - 10 years								30	100	48			
378	Coors Land - Middle Yard, Off Hawkins Lane, Burton	8.5	250	yes	Yes	Yes	Yes	Yes	0 - 5 years					30	60	60	60	40				
379	Land Adjacent West of Uttoxeter	1.35	40	Yes	Yes	Yes	No	Yes	6 - 10 years						10	30						
380	Land North of Beamhill Rd, Burton	7.39	220	Yes	Yes	Yes	No	Yes	6 - 10 years							15	30	30	30	30	30	30
381	Derby Rd, Burton	4.39	200	Yes	No	Yes	No	Yes	11 - 15 Years											15	30	30
				-		-	-			0	526 526			1366 4003	1589 5592	1622 7214	1663 8877	1483 10360	1245 11605	1156 12761	930 13691	726 14417

1176.08 23385

2026/27	2027/28	15 yrs+	Total dwo
			3
			4
			1
			15
			22
			32
			17
			25
			4
25			22
30	30	65	20
600	255	2576	
15017	15272	17848	

l dwoll	ls it GF/BF
	-
-	Green
0	Green
37	Green
45	Green
10	Green
150	Green
0	Brown
0	Brown
325	Green
178	Green
250	Brown
40	Green
220	Green
200	Brown
	Green
	Brown